SALT LAKE CITY COUNCIL STAFF REPORT

DATE: November 4, 2010

SUBJECT: Petitions PLNPCM2010-00369 and 2010-00370

Hatch Family Chocolates request to:

• Change the Avenues Master Plan Future Land Use Map and the

Residential Mixed Use RMU-35 zoning use table, and

Rezone property located at 376 East 8th Avenue from Special Development Pattern Residential SR-1A to Residential Mixed Use

RMU-35

STAFF REPORT BY: Janice Jardine

Land Use Policy Analyst

AFFECTED COUNCIL DISTRICTS: If the ordinance is adopted the master plan and rezoning will affect

Council District 3 and the zoning text change will affect Council

Districts citywide

ADMINISTRATIVE DEPT: Community and Economic Development

AND CONTACT PERSON: Ray Milliner, Principal Planner

NOTICE REQUIREMENTS: Newspaper advertisement and written notification to surrounding

property owners 14 days prior to the Public Hearing

POTENTIAL MOTIONS:

The Council may wish to consider taking final action on this item after the public hearing is closed. This would allow the applicant to move forward with their project.

- 1. ["I move that the Council"] Adopt an ordinance that would:
 - a. Change the Avenues Master Plan Future Land Use Map from single family residential to commercial/business,
 - b. Change the Residential Mixed Use RMU-35 zoning use table to allow restaurants without drive-thru services as a permitted use, and
 - c. Rezone property located at 376 East 8th Avenue from Special Development Pattern Residential SR-1A to Residential Mixed Use RMU-35.
- 2. ["I move that the Council"] Not adopt the ordinance that would:
 - d. Change the Avenues Master Plan Future Land Use Map from single family residential to commercial/business,
 - e. Change the Residential Mixed Use RMU-35 zoning use table to allow restaurants without drive-thru services as a permitted use, and
 - f. Rezone property located at 376 East 8th Avenue from Special Development Pattern Residential SR-1A to Residential Mixed Use RMU-35.
- 3. I further move that the Council adopt a Legislative Action requesting the Administration propose standards for changing adopted master plans to be included in the City zoning regulations. (The Planning staff report notes that there are no specific standards in the Salt Lake City Zoning Ordinance for Master Plan Amendments, but State Law outlines the criteria for amending a master plan relating to noticing requirements.)

The following information was provided previously for the Council Work Session on October 19, 2010. It is provided again for background purposes.

KEY ELEMENTS:

- A. An ordinance has been prepared for Council consideration that would:
 - 1. Change the Avenues Master Plan Future Land Use Map from single family residential (4-8 units/acre) to commercial/business,
 - 2. Change the Residential Mixed Use RMU-35 zoning use table to allow restaurants without drive-thru services as a permitted use, and
 - 3. Rezone property located at 376 East 8th Avenue from Special Development Pattern Residential SR-1A to Residential Mixed Use RMU-35.
- B. The proposal would facilitate relocation of the Hatch Family Chocolate business from its current location and allow expansion of the building at 8th Avenue to accommodate additional commercial/office space.
- C. Key elements from the Administration's transmittal and Planning staff report are noted below. (Please refer to the Administration's transmittal and Planning staff report for additional details.)
 - 1. The property at 376 8th Avenue is commonly referred to as the 8th Street Market. The existing building was permitted as a "store and parking lot" in 1964 and is considered a legal nonconforming use in the SR-1A zone. The lot is approximately 26,734 square feet in size with 41 existing parking stalls and an approximately 11,000 square foot commercial building.
 - 2. The applicant is proposing a multi-unit mixed-use development with primary access from 8th Avenue. The expansion would consist of a 1,000 square foot two story addition in the rear of the building, an elevator and extensive renovations to the existing building. The first floor would house 3 commercial units, one for the applicant's chocolate business and the other two to be determined. The second floor would have a small office for the chocolate business and a residential unit.
 - 3. The property is located in a residential area surrounded on three sides by single family residential homes with a large medical office to the north. LDS Hospital is located a half block to the west. Primary access to the property is from 8th Avenue to the north and a small driveway on the west from C Street.
 - 4. The City Council is being asked to determine whether or not a policy change in the Avenues Master Plan from low density residential to commercial/business on the site is appropriate. If it is decided in the affirmative, then positive motions for the master plan and zoning text changes and rezoning should follow.
 - 5. If the City Council adopts the proposed ordinances, the mixed use will be processed as a permitted use. No further board or commission action will be necessary.
 - 6. Currently restaurants are a permitted use in the RMU zone, but not allowed in the RMU-35 or RMU-45 zones. Allowing a restaurant without drive-thru services in the RMU-35 zone would have an impact greater than just that on the proposed site, as it would be allowed throughout the City (currently there are no RMU-35 zoned areas).
 - a. Generally commercial units in mixed use developments are small (the unit in the current proposal is 1,700 square feet), meaning the impact of the restaurant use would be diminished. The prohibition of the drive-thru further enhances the residential nature of the area.

- b. The proposed zoning text change will allow an additional use that will support the local neighborhood and other uses. In the case of the 8th Avenue project, a restaurant on site will provide an alternative for people visiting the hospital as well as for local residents.
- c. The use coincides with current planning practices of making various types of uses available to the public in a more residential setting.
- 7. The proposed zoning ordinance amendment recognizes the changing philosophy among community leaders that it is important to make a variety of commercial uses available to the public within easy walking distance of their homes. Throughout the past few years, general attitudes toward walkability and the need to eliminate the number of vehicle trips a family takes have evolved into a recognition that commercial uses among residential neighborhoods is a benefit and not a nuisance.
- 8. The applicant met with staff to determine which zoning designation would be most appropriate for the site. It was determined that the RMU-35 would have the fewest impacts on adjacent property owners while still enabling the uses that the applicant is proposing (assuming the proposed amendment to allow a restaurant without a drive-thru is approved).
 - a. The Community Business CB and Community Shopping CS zones were eliminated due to the high impact uses that are allowed in each.
 - b. The Neighborhood Commercial CN zone was eliminated because the maximum lot size for that zone is 16,000 square feet (this property is 26,734 square feet).
 - c. The Residential Business RB was eliminated because it did not allow enough flexibility.
- 9. The Planning staff report notes the following comparison of zoning district area requirements in relation to the proposed development.

	SR-3, SR-1A Ordinance Requirement	RMU-35 Zoning Ordinance Requirement	Proposed
Lot Area	Commercial not allowed, 5,000 square feet per dwelling unit.	No Minimum	26,734 Square feet
Lot Width	Minimum 50 feet of frontage	Minimum 50 feet of frontage	160 feet
Building Height	Maximum 20 feet for a flat roof measured from established grade	Maximum 35 feet to ridge line measured from established grade	Approximately 23 feet,
Yard Requirements	Front = 20 feet or street average Side = 10' and 4' Rear = 25% of lot depth not to exceed 30'	Front yard: No setback is required. Side yard: No setback is required. Rear yard: Twenty five percent (25%) of lot depth but need not exceed thirty feet (30').	Front = 0' feet Side = 6' Rear = 22'
Building Coverage	40% of lot area	N/A	30 % approximately
Parking	2 spaces per unit.	2 spaces per 1,000 square feet of leasable area.	41 parking stalls

- D. The purpose of the Residential Mixed Use RMU-35 district is to implement the objectives of the applicable master plan through district regulations that reinforce the residential character of the area and encourage the development of areas as low/medium density residential urban neighborhoods containing supportive retail, service commercial, and small scale office uses.
- E. The purpose of the Special Development Pattern Residential SR-1 and SR-1A zoning districts is to maintain the unique character of older predominantly low-density neighborhoods that display a variety of yards, lot sizes and bulk characteristics.
- F. The Planning staff report provides an analysis and findings for the Zoning Ordinance Standards for General Amendments and Zoning Map Changes. The standards were evaluated in the Planning staff report and considered by the Planning Commission. (Discussion and findings for the standards are found in the August 11, 2010 Planning staff report, pgs. 8-11.)
- G. All applicable City Departments and Divisions were provided the proposed text change. Development proposals will be required to comply with City standards and regulations and demonstrate that there are adequate services to meet the needs of the project.
- H. The public process included a presentation to the Greater Avenues Community Council on July 7, 2010 and written notification of the Planning Commission hearing sent to Community Council Chairs, surrounding property owners and the Planning Division electronic list serve. Notice was also posted on the City's website. The Administration's transmittal indicates:
 - 1. The Greater Avenues Community Council provided a favorable recommendation.
 - 2. Comments received have been in favor of the project.
- I. On August 11, 2010, the Planning Commission held a public hearing and voted to forward a positive recommendation to the City Council for the proposed master plan and zoning text changes and rezoning. (Please see the Planning Commission minutes for details.) During the Planning Commission discussion a question was raised regarding whether it would be appropriate to also allow restaurants without drive-thru services in the RMU-45 zoning district.
 - 1. Planning staff indicated that currently there is a project underway in the Planning Division that is reevaluating permitted and conditional uses in all zoning districts. Allowing restaurants without drivethru services in the RMU-45 zoning district would be evaluated as part of this project.
 - 2. The Planning staff report notes that currently restaurants are a permitted use in the RMU zone, but not allowed in the RMU-35 or RMU-45 zones.

MATTERS AT ISSUE /POTENTIAL QUESTIONS FOR THE ADMINISTRATION:

- A. The Council may wish to request a brief update on the status of the Small Neighborhood Business project currently underway in the Planning Division. The Administration's transmittal and Planning staff report note:
 - 1. Concurrent to this proposal, the Planning Division is conducting a comprehensive survey of small businesses operating in the residential neighborhoods of the City. The purpose is to preserve and enhance sustainability in our neighborhoods. This effort builds upon past efforts to allow and encourage commercial land uses that provide important community gathering spaces, necessary services, employment and an enhanced tax base for the City. Upon completion of the survey, zoning map and master plan amendments will be proposed and brought before the Commission and Council.
 - 2. Were this application not received, the subject property would have been a candidate for a master plan amendment and rezone as part of the larger small business initiative.

- 3. The proposed zoning map amendment coincides with current City efforts to amend and update all related City master plans and planning documents to recognize existing nonconforming commercial uses in neighborhoods and make them legal conforming uses.
- B. The Council may wish to discuss with the Administration if it may be appropriate to establish in the City zoning regulations written standards or criteria to be considered when changes to the City's adopted land use policy documents are requested. The Planning staff report notes that there are no specific standards in the Salt Lake City Zoning Ordinance for Master Plan Amendments, but State Law, Section 10-9a-204, Notice of Public Hearings and Public Meetings to Consider General Plan or Modifications outlines the criteria for amending a master plan relating to noticing requirements.

MASTER PLAN AND POLICY CONSIDERATIONS:

- A. The Administration's transmittal notes:
 - 1. The Future Land Use Map in the Avenues Master Plan defines the property as low density residential 4-8 units per acre. The proposal would change that designation to commercial/business.
 - 2. The Land Use section of the Avenues Master Plan states "Additional retail services may eventually be needed in the Avenues. However, locational decisions for changing zoning to accommodate a new retail service should not be made until Avenues residents express the need for additional retail shopping. At that point, the following criteria should be considered in evaluating possible locations."
 - a. **Criteria 1**: The need of the proposed business must be documented through obvious community support.
 - **Analysis**: The proposed project has been reviewed by the Greater Avenues Community Council, who voted unanimously to support the proposed application. Staff has received letters of support for the project. No negative feedback has been received at this time.
 - b. **Criteria 2**: Property owners must show the need for the business with regard to a city-wide perspective.

Analysis:

- The applicant has established the need for the chocolate business by virtue of his success in the Avenues. The Hatch Family Chocolates business has operated successfully for a number of years at its current location at the corner of 4th Avenue and E Street. This point is further demonstrated by the fact that the operation has outgrown its current location and is in need of a larger space.
- Policy makers have consistently emphasized the need to foster and grow local business and industry within the City. These businesses promote sustainability through the use of local products and foods, and by providing residents with a walkable alternative to driving outside of their neighborhoods. They promote economic growth by providing jobs, increased tax base and fuel to our economy.
- c. Criteria 3: The property must be located on a street that can handle the additional traffic. Analysis: This use has vehicle access routes similar to those used by vehicles going to and from the hospital. As a result, the impact of vehicle traffic to and from the site will be less than were the use proposed in a more quiet area of the Avenues.
- d. **Criteria 4**: The site must be large enough to provide adequate open space and parking without overcrowding the lot.
 - **Analysis**: The impacts of the mixed use on adjacent property owners will be mitigated by the fact that the site has sufficient onsite parking and adequate access. As a result, patrons, delivery trucks and other vehicular impacts will be staged on site, rather than from the street. All potential uses on the site will be reviewed by staff for compliance with applicable parking regulations prior to the issue of a building permit or business license.
- e. **Criteria 5**: Business projects must be of a scale and density that will not negatively impact neighboring residential properties.
- f. Criteria 6: The proposal should not involve the demolition of residential structures.

Analysis: No buildings are proposed to be demolished as part of this application.

g. **Criteria 7**: The proposal must be accompanied by a market analysis indicating a need and market area.

Analysis: The applicant has established the need for the chocolate business by virtue of his success in the Avenues. The Hatch Family Chocolates business has operated successfully for a number of years at its current location at the corner of 4th Avenue and E Street. This point is further demonstrated by the fact that the operation has outgrown its current location and is in need of a larger space. As a result, staff finds that the need for a market analysis is not necessary.

- Additional citywide Master Plan and Policy considerations are provided below.
- B. The City's Strategic Plan and the Futures Commission Report express concepts such as maintaining a prominent sustainable city, ensuring the City is designed to the highest aesthetic standards and is pedestrian friendly, convenient, and inviting, but not at the expense of minimizing environmental stewardship or neighborhood vitality. The Plans emphasize placing a high priority on maintaining and developing new affordable residential housing in attractive, friendly, safe environments and creating attractive conditions for business expansion including retention and attraction of large and small businesses.
- C. The Council's growth policy notes that growth in Salt Lake City will be deemed the most desirable if it meets the following criteria:
 - 1. Is aesthetically pleasing;
 - 2. Contributes to a livable community environment;
 - 3. Yields no negative net fiscal impact unless an overriding public purpose is served; and
 - 4. Forestalls negative impacts associated with inactivity.
- D. The City Transportation Master Plan contains policy statements that include support of alternative forms of transportation, considering impacts on neighborhoods on at least an equal basis with impacts on transportation systems and giving all neighborhoods equal consideration in transportation decisions.
- E. The City's 1990 Urban Design Element includes statements that emphasize preserving the City's image, neighborhood character and maintaining livability while being sensitive to social and economic realities. Policy concepts include:
 - 1. Allow individual districts to develop in response to their unique characteristics within the overall urban design scheme for the city.
 - 2. Ensure that land uses make a positive contribution to neighborhood improvement and stability.
 - 3. Ensure that building restoration and new construction enhance district character.
 - 4. Require private development efforts to be compatible with urban design policies of the city regardless of whether city financial assistance is provided.
 - 5. Treat building height, scale and character as significant features of a district's image.
 - 6. Ensure that features of building design such as color, detail, materials and scale are responsive to district character, neighboring buildings, and the pedestrian.

CHRONOLOGY:

Please refer to the Administration's transmittal for a complete chronology of events relating to the proposed master plan, zoning map and zoning text changes.

• June 8, 2010 Petition received

• June 16, 2010 Petition assigned to planner

• July 7, 2010 Greater Avenues Community Council meeting

August 11, 2010 Planning Commission Public Hearing

• August 24, 2010 Ordinance requested from the City Attorney's Office

October 6, 2010 Transmittal received in City Council Office

cc: David Everitt, Karen Hale, Bianca Shreeve, Holly Hilton, Ed Rutan, Lynn Pace, Paul Nielson, Frank Gray, Mary De La Mare-Schafer, Wilf Sommerkorn, Cheri Coffey, Joel Paterson, Nick Norris, Ray Milliner, Craig Spangenberg, Randy Isbell, Orion Goff, Les Koch, Larry Butcher, Jeff Niermeyer, Tom Ward, Brad Stewart, Tim Harpst, Kevin Young, John Naser, City Council Liaisons, Mayors Liaisons

File Location: Community Development Dept., Planning Division, Master Plan, Zoning Map (rezoning) and Zoning Text Changes, Hatch Family Chocolates, 376 East 8th Avenue

Vicinity Map



FRANK B. GRAY DIRECTOR

SALT' LAKE; GHTY/ CORPORATI

DEPARTMENT OF COMMUNITY & ECONOMIC DEVELOPMENT OFFICE OF THE DIRECTOR

MARY DE LA MARE-SCHAEFER DEPUTY DIRECTOR

ROBERT FARRINGTON, JR. DEPUTY DIRECTOR

CITY COUNCIL TRANSMITTAL

David Everitt, Chief of Staff

Date Received

Date sent to Council:

TO:

Salt Lake City Council

JT Martin, Chair

DATE: September 24, 2010

FROM:

Frank Gray, CED Director

SUBJECT:

Petition PLNPCM2010-00369 Master Plan Amendment

Petition PLNPCM2010-00370-Zoning Map Amendment and Zoning Ordinance

Amendment

STAFF CONTACT: Ray Milliner, Principal Planner (801) 535-7645 ray.milliner@slcgov.com

DOCUMENT TYPE: Ordinance

COMMISSION MOTION & FINDINGS: Motion to forward a positive recommendation to the City Council. Vote 9-0 in favor.

RECOMMENDATION: That the City Council hold a briefing and schedule a Public Hearing

BACKGROUND/DISCUSSION:

The applicant, Hatch Family Chocolates, is the owner of a small hand dipped chocolate shop at the corner of 4th Avenue and E Street. The purpose of the amendments is to enable a mixed use development at 376 East 8th Avenue. The applicant would like to move his chocolate business to that site. This application would:

- Modify the Avenues Zoning Map to change the zone at 376 East 8th Avenue from SR-1A to RMU-35
- Modify the Future Land Use Map in the Avenues Master Plan from single family residential to Commercial/Business.
- Modify Chapter 21A.24.190 Table of Permitted and Conditional Uses by residential districts to allow "restaurants without drive through services" in the Residential Mixed Use (RMU-35) zone.

451 SOUTH STATE STREET, ROOM 404 P.O. BOX 145486, SALT LAKE CITY, UTAH 84114-5486 TELEPHONE: 801-535-6230 FAX: 801-535-6005 WWW.SLCGOV.COM/CED



The property at 376 8th Avenue is commonly referred to as the 8th Street Market. The lot is approximately 26,734 square feet in size, with 41 existing parking stalls and an approximately 11,000 square foot commercial building. The applicant would like to expand the existing building to accommodate 3 commercial units (one for his hand dipped chocolate business), and an office use. The expansion would consist of a 1,000 square foot two story addition in the rear of the building, an elevator and extensive renovations to the existing building.

The property is surrounded on three sides by single family residential homes, with a large medical office to the north. LDS Hospital is located a half block to the west. The Future Land Use Map in the Avenues Master Plan defines the property as low density residential 4-8 units per acre. The proposal would change that designation to commercial/business.

Master Plan Considerations

Standard "1" of Section 21A.50.050 of the Zoning Ordinance requires the Planning Commission and City Council to consider whether a zoning map amendment is consistent with the purposes, goals, objectives and policies of the various City planning documents. In this case, the Future Land Use Map of the Avenues Master Plan is not. Therefore, the City Council is being asked to determine whether or not a policy change from low density residential to commercial/business on the site is appropriate. If it is decided in the affirmative, then positive motions for the master plan amendment and zoning map amendment should follow.

When reviewing the project, the Planning Commission applied 7 criteria found in the Land Use section of the Avenues Master Plan (see page 7 of the Planning Commission staff report exhibit 5.B). These criteria are intended to define when it is appropriate to allow new retail services in the area. The Commission found that the proposed amendment met the criteria based on the fact that the business will promote sustainability through the use of local products and foods, and by providing residents with a walkable alternative to driving outside of their neighborhoods. Further, it will promote economic growth by providing jobs and increasing the tax base.

Concurrent to this proposal, the Planning Division is conducting a comprehensive survey of small businesses operating in the residential neighborhoods of the City. The purpose is to preserve and enhance sustainability in our neighborhoods. This effort builds upon past efforts to allow and encourage commercial land uses that provide important community gathering spaces, necessary services, employment and an enhanced tax base for the City.

The 8th Avenue Market is featured as non-conforming in the draft study, and contemplated for a rezone and master plan amendment. The applicant decided to submit this separate application to speed up the review process for this particular site.

PUBLIC PROCESS:

This project was presented to the Avenues Community Council on July 7, 2010. The project was reviewed and a motion to forward a positive recommendation to the planning Commission was made. The motion passed unanimously (letter from Community Council Chair attached as exhibit 6).

Staff has received a telephone call regarding the project, and some written comment. All comment at the time of this writing has been in favor of the project (written comment attached as Exhibit 7 and in Exhibit F of the Planning Commission staff report Exhibit 5B). The Planning Commission held a public hearing on <u>August 11, 2010</u>. The project was generally viewed as a favorable development for the neighborhood, and a positive recommendation was forwarded to the City Council. The vote was unanimous.

RELEVANT ORDINANCES

Amendments to the Zoning Ordinance and Maps are authorized under Section 21A.50 of the Salt Lake City Zoning Ordinance, as detailed in Section 21A.50.050: "A decision to amend the text of this title or the zoning map by general amendment is a matter committed to the legislative discretion of the City Council and is not controlled by any one standard." It does, however, list five standards, which should be analyzed prior to rezoning property (Section 21A.50.050 A-E). The five standards are discussed in detail starting on page 3 of the Planning Commission Staff Report (Exhibit 5B).

TABLE OF CONTENTS

- 1. CHRONOLOGY
- 2. ORDINANCE
- 3. CITY COUNCIL PUBLIC HEARING NOTICE
- 4. MAILING LABELS
- 5. PLANNING COMMISSION
 - 5.A. POSTMARK OF PLANNING COMMISSION NOTICE
 - 5.B. PLANNING COMMISSION STAFF REPORT
 - **5.C. PLANNING COMMISSION MINUTES**
- **6.** COMMUNITY COUNCIL INFORMATION
- 7. PUBLIC COMMENT RECEIVED AT OR AFTER THE PLANNING COMMISSION PUBLIC HEARING
- **8.** ORIGINAL PETITION

PROJECT CHRONOLOGY

Petitions: PLNPCM2010-00369 & PLNPCM2010-00370

June 8, 2010	Petition received by Planning.
June 16, 2009	Petition Assigned to Ray Milliner for staff analysis and processing
July 7, 2010	Petition reviewed by Greater Avenues Community Council
August 2, 2010	Planning Commission hearing notice was published in the paper and notices were mailed to adjacent property owners.
August 11, 2010	Planning Commission held public hearing and voted unanimously to forward a positive recommendation to the City Council.
August 25, 2010	Planning Commission ratified minutes for August 11, 2010 meeting.
August 24, 2009	Staff requests ordinance from City Attorney's office.
	Staff received draft of proposed ordinance from City Attorney's Office.

SALT LAKE CITY ORDINANCE No. of 2010

(Amending the zoning map pertaining to property located at 376 East 8th Avenue from Special Development Pattern Residential (SR-1A) to Residential Mixed Use (RMU-35); amending the Avenues Master Plan future land use map; and amending section 21A.24.190 to allow restaurants without drive through services in the RMU-35 zone)

An ordinance amending the zoning map to re-zone property located at 376 East 8th Avenue from Special Development Pattern Residential (SR-1A) to Residential Mixed Use (RMU-35), amending the Avenues Master Plan future land use map, and amending section 21A.24.190 to allow restaurants without drive through services in the RMU-35 zone pursuant to Petition Nos. PLNPCM2010-00369 and PLNPCM2010-00370.

WHEREAS, the Salt Lake City Planning Commission ("Planning Commission") held a public hearing on August 11, 2010 on an application submitted by Hatch Family Chocolates ("Applicant") to amend the City's zoning map to re-zone property located at 376 East 8th Avenue (the "Property") from Special Development Pattern Residential (SR-1A) to Residential Mixed Use (RMU-35), to amend the Avenues Master Plan future land use map, and to amend section 21A.24.190 (Zoning: Table of Permitted and Conditional Uses for Residential Districts) to allow restaurants without drive through services in the RMU-35 zone pursuant to Petition Nos. PLNPCM2010-00369 and PLNPCM2010-00370; and

WHEREAS, at its August 11, 2010 meeting, the Planning Commission voted in favor of forwarding a positive recommendation to the Salt Lake City Council ("City Council") on said applications; and

WHEREAS, after a public hearing on this matter the City Council has determined that the following ordinance is in the City's best interests.

NOW, THEREFORE, be it ordained by the City Council of Salt Lake City, Utah:

SECTION 1. Amending the Zoning Map. The Salt Lake City zoning map, as adopted by the Salt Lake City Code, relating to the fixing of boundaries and zoning districts, shall be and hereby is amended to reflect that the Property located at 376 East 8th Avenue (Tax ID No. 09-31-259-006-0000), and which is more particularly described on Exhibit "A" attached hereto, shall be and hereby is re-zoned from Special Development Pattern Residential (SR-1A) to Residential Mixed Use (RMU-35).

SECTION 2. <u>Amending the Avenues Master Plan</u>. The future land use map of the Avenues Master Plan shall be and hereby is amended to change the designated appropriate land use for the Property from single family residential to mixed use.

SECTION 3. Amending text of *Salt Lake City Code* section 21A.24.190. That section 21A.24.190 of the *Salt Lake City Code* (Zoning: Table of Permitted and Conditional Uses for Residential Districts), shall be, and hereby is, amended to indicate that the use category of "Restaurants, without drive-through facilities" is a permitted use in the RMU-35 zoning district. Accordingly, the "Restaurants, without drive-through facilities" use category of the Table of Permitted and Conditional Uses for Residential Districts is amended to read as indicated on Exhibit "B" hereto.

SECTION 4. <u>Effective Date</u>. This ordinance shall become effective on the date of its first publication.

Passed by the City Council of Salt Lake City	y, Utah, this,
2010.	
ATTEST AND COUNTERSIGN:	CHAIRPERSON
CITY RECORDER	
Transmitted to Mayor on	
Mayor's Action:Approved	Vetoed.
MAYO	OR
CITY RECORDER	
(SEAL) Bill No of 2010. Published:	APPROVED AS TO FORM Salt Lake City Attorney's Office Date: Description of 20/0 By: Faul C. Nielson, Senior City Attorney

HB_ATTY-#14854-v1-Ordinance_-_Hatch_Family_Chocolates.DOC


Exhibit A

Property Description:

BEG 99 FT E FR NW COR LOT 3 BLK 103 PLAT D SLC SUR E 173 FT S 115.5 FT W 37 FT S 49.5 FT W 136 FT N 165 FT TO BEG 4693-0584 6191-0580 6204-1175 6645-1378

EXHIBIT "B" (Legislative Version)

	Permitted And Conditional Uses, By District Residential Districts																	
Use	FR-1/ 43,560	FR-2/ 21,780	FR-3/ 12,000	R-1/ 12,000	R-1/ 7,000	R-1/ 5,000	SR-1	SR-2	SR-3	R-2	RMF-30	RMF-35	RMF-45 RMF-75	RB	R-MU-35	R-MU-45	R-MU	RO
Restaurants, without drive- through facilities	THE PARTY OF THE P			at the section of the	The second secon			A Maria de Maria de Maria de Maria de Arta de Maria de Arta de Maria de Arta de Maria de Arta de Arta de Maria de Arta			4				D.		Р	WATER TO THE PARTY OF THE PARTY



3. City Council Public Hearing Notice

NOTICE OF PUBLIC HEARING

The Salt Lake City Council will hold a public hearing regarding Petitions PLNPCM2010-00369 & PLNPCM2010-00370, a request by Hatch Family Chocolates for the following:

- Modify the Avenues Zoning Map to change the zone at 376 East 8th Avenue from SR-1A to RMU-35
- Modify the Future Land Use Map in the Avenues Master Plan from single family residential to Commercial/Business.
- Modify Chapter 21A.24.190 Table of Permitted and Conditional Uses by residential districts to allow "restaurants without drive through services" in the Residential Mixed Use (RMU-35) zone.

As part of its review, the City Council is holding an advertised public hearing to receive comments regarding the petition. During this hearing, anyone who would like to address the City Council about this issue will be given an opportunity to speak. The hearing will be held:

Date:

Time: 7:00 p.m.

Place: Room 315 (City Council Chambers)*

Salt Lake City and County Building

451 S. State Street Salt Lake City, UT

*Please enter building from east side.

If you have any questions relating to this proposal or would like to review the petition on file, please contact Ray Milliner, Principal Planner, at (801) 535-7645 between the hours of 8:00 a.m. and 5:00 p.m., Monday through Friday or via e-mail at ray.milliner@slcgov.com.

People with disabilities may make requests for reasonable accommodations no later than 48 hours in advance in order to attend this public hearing. Accommodations may include alternate formats, interpreters, and other auxiliary aids. The City & County Building is an accessible facility. For questions, requests, or additional information, please contact the City Council Office at (801) 535-7600, or TDD (801) 535-6021.

[09-31-261-009-0000] DILLON, WILLIAM H, ET AL 1082 W MOUNTAINSTONE GREEN VALLEY, AZ 85614

[09-31-261-005-0000] STRALEY, MARILYN A D; ET AL 1629 E GLENHAVEN DR PHOENIX, AZ 85048

[09-31-402-011-0000] BOOTH, HARRY R & SHARON M; TRS 3529 ROLPH WAY EL DORADO HILLS, CA 95762-4416

[09-31-292-003-0000] TELANDER, BRUCE N & BARBARA J; JT 150 S 5TH ST #2800 MINNEAPOLIS, MN 55402

[09-31-402-001-0000] B.G. DRENNAN PROPERTIES LC 8131 S CREEK CIR COTTONWOOD HTS, UT 84093

[09-31-288-004-0000] JENSEN ENGLE, LLC 814 SPRING POND DR FARMINGTON, UT 84025-3853

[09-31-402-009-0000] BLUE SKY GROUP LLC 4000 N 250 E PARK CITY, UT 84098-

[09-31-261-001-0000] SHORE, ROSA M 334 N 'C' ST SALT LAKE CITY, UT 84103-2740

[09-31-262-004-0000] LENZ, PETER S & CAROL A; JT 324 N 'D' ST SALT LAKE CITY, UT 84103-2746

[09-31-261-008-0000] FINEAGAN, CAROL P 333 N 'D' ST SALT LAKE CITY, UT 84103-2747 [09-31-261-010-0000] DILLON, WILLIAM H, ET AL 1082 W MOUNTAINSTONE GREEN VALLEY, AZ 85614

[09-31-426-004-0000] RASMUSSEN, RICHARD P 1611 CENTRAL AVE #B ALAMEDA, CA 94501-6507

[09-31-402-007-0000] STANLEY, JARED 727 15TH AVE SAN FRANCISCO, CA 94118-3506

[09-31-292-016-0000] LEUNG, CHLOE & DAVID C; JT 315 COLBURN AVENUE CLARKS SUMMIT, PA 18411

[09-31-253-030-0000] ENSIGN PLACE HOMEOWNERS ASSOCIATION 2845 E PALMA WY COTTONWOOD HTS, UT 84121-7004

[09-31-426-005-0000] SILCOX, FIONA A; TR (FAS TR) 14433 S SHEEPROCK DR HERRIMAN, UT 84096-3455

[09-31-261-003-0000] MORRIS, PETER R & LORI A; JT 330 N 'C' ST SALT LAKE CITY, UT 84103-2740

[09-31-402-013-0000] SMITH, PAUL & ZULAICA, JOANN C; JT 317 N 'D' ST SALT LAKE CITY, UT 84103-2747

[09-31-262-003-0000] MAVOR, JOHN H & MARIANA L S; JT 326 N 'D' ST SALT LAKE CITY, UT 84103-2746

[09-31-262-002-0000] BOWLAND, JOSHUA M 334 N 'D' ST SALT LAKE CITY, UT 84103-2746 [09-31-261-004-0000] STRALEY, MARILYN A D; ET AL 1629 E GLENHAVEN DR PHOENIX, AZ 85048

[09-31-292-012-0000] LEWIS-REILLY, DEAUN; TR PO BOX 1181 CRESCENT CITY, CA 95531

[09-31-288-005-0000] VAN DE WETERING, JAÑ C & CAROL L; TRS 863 COLORADO BLVD SANTA ROSA, CA 95405

[09-31-284-010-0000] FRANCIS, JEAN B; TR ET AL; 283 S RIVER ROAD ALPINE, UT 84004

[09-31-403-006-0000] ALF ENTERPRISES LC 12976 S 300 E DRAPER, UT 84020-8796

[09-31-426-008-0000] ROBERTS, C STEWART & CONNIE J (TRS) 2846 N 1050 E LEHI, UT 84043

[09-31-261-002-0000] ORSINI, GIORGIO & SHORE, ROSA O; TRS 334 N 'C' ST SALT LAKE CITY, UT 84103-2740

[09-31-403-001-0000] WANKIER, JAMIE 320 N 'D' ST #2 SALT LAKE CITY, UT 84103-3196

[09-31-262-012-0000] MAVOR, JOHN H & MARIANA L S; JT 326 N 'D' ST SALT LAKE CITY, UT 84103-2746

[09-31-262-001-0000] ORTON, MIGAN 340 N 'D' ST SALT ŁAKE CITY, UT 84103-2746 [09-31-259-003-0000] WALZ, STEWART C & MARYBETH; JT 380 N 'D' ST SALT LAKE CITY, UT 84103-2749 [09-31-403-010-0000] CLINE, BENJAMIN J 303 N 'E' ST SALT LAKE CITY, UT 84103-2753 [09-31-403-009-0000] HOLFELTZ, BERT R & VIOLET B 307 N 'E' ST SALT LAKE CITY, UT 84103-2753

[09-31-403-008-0000] WEIXLER, RONALD A & WENDY M; JT 313 N 'E' ST SALT LAKE CITY, UT 84103-2753 [09-31-426-001-0000] SIMMS, JON & ANGI; JT 316 N 'E' ST SALT LAKE CITY, UT 84103-2752 [09-31-403-007-0000] WALKER, GARY D; TR (G D W RV TR) 321 N 'E' ST SALT LAKE CITY, UT 84103-2753

[09-31-262-009-0000] BARNES, DOUGLAS A & COLLEEN L; JT 335 N 'E' ST SALT LAKE CITY, UT 84103-2753 [09-31-262-008-0000] RICHARDSON, JAMI L & MARK A; JT 337 N 'E' ST SALT LAKE CITY, UT 84103-2753 [09-31-262-007-0000] BURNINGHAM, EDNA P; TR 339 N 'E' ST SALT LAKE CITY, UT 84103-2753

[09-31-284-005-0000] PETERSEN, JEREMY J & JOHANNA; JT 364 N 'E' ST SALT LAKE CITY, UT 84103-2755 [09-31-284-004-0000] WONG, J RUSSELL & VRTIS, JOAN M; JT 372 N 'E' ST SALT LAKE CITY, UT 84103-2755 [09-31-284-022-0000] WONG, J RUSSELL & VRTIS, JOAN M; JT 372 N 'E' ST SALT LAKE CITY, UT 84103-2755

[09-31-284-021-0000] HUMPHREYS, LLEWELLYN B & SALLY F; TRS 380 N 'E' ST SALT LAKE CITY, UT 84103-2755 [09-31-284-002-0000] BRAM, JEFFREY A 384 N 'E' ST SALT LAKE CITY, UT 84103-2755 [09-31-259-009-0000] STOCKMAN, JOHN & MERLENE; TRS 385 N 'E' ST SALT LAKE CITY, UT 84103-2754

[09-31-280-005-0000] LAWRENCE, PATRICK K & ANN F; JT 420 N 'E' ST SALT LAKE CITY, UT 84103-2832

[09-31-280-004-0000] LAWRENCE, PATRICK K & ANN; TC 424 N 'E' ST SALT LAKE CITY, UT 84103-2832 [09-31-280-011-0000] LAWRENCE, PATRICK & ANN F; JT 426 N 'E' ST SALT LAKE CITY, UT 84103-2832

*[09-31-280-003-0000] LAWRENCE, PATRICK K & ANN F; JT 426 N 'E' ST SALT LAKE CITY, UT 84103-2832 [09-31-292-011-0000] MENTES, ANN C; TR 468 N 'E' ST SALT LAKE CITY, UT 84103-2850 [09-31-292-013-0000] BROWN, STEPHANIE 474 N 'E' ST SALT LAKE CITY, UT 84103-2850

[09-31-292-014-0000] SMITH, DUSTIN M & O'VERY-SAYLOR, PAULA; JT 478 N 'E' ST #14 SALT LAKE CITY, UT 84103 [09-31-292-015-0000] COOK, CYNTHIA M 480 N 'E' ST SALT LAKE CITY, UT 84103-2850 [09-31-426-009-0000] FRIEDMAN, HELEN E 311 N 'F' ST SALT LAKE CITY, UT 84103-3057

[09-31-288-012-0000] MCENTEE, JANET 323 N 'F' ST SALT LAKE CITY, UT 84103-3057 [09-31-284-013-0000] NELSON, LYNN 365 N 'F' ST SALT LAKE CITY, UT 84103-2756 [09-31-284-012-0000] MCBRIDE, MICHAEL J 375 N 'F' ST SALT LAKE CITY, UT 84103-2756

[09-31-284-009-0000] FEHLBERG, MARK A & AMY; JT 387 N 'F' ST SALT LAKE CITY, UT 84103-2756 [09-31-280-010-0000] BURNETT, MATTHEW D & RACHEL A; JT 423 N 'F' ST SALT LAKE CITY, UT 84103-2838 [09-31-259-004-0000] WATSON, PATRICIA M; TR ET AL 727 S 1000 W SALT LAKE CITY, UT 84104-1435 [09-31-292-017-0000] NORTH CREST II HOME OWNERS ASSOC 925 E 900 S SALT LAKE CITY, UT 84105-1401 [09-31-259-006-0000] 8TH AVENUE PROPERTIES, LLC 1769 E BRYAN AVE SALT LAKE CITY, UT 84108-2670 [09-31-259-008-0000] EIGHTH AVENUE LTD 773 N CATHERINE ST SALT LAKE CITY, UT 84116-2003

[09-31-253-013-0000] COCHRAN, KATHLEEN L; TR 347 N CENTER ST SALT LAKE CITY, UT 84103-1622 [09-31-253-014-0000] COCHRAN, KATHLEEN L; TR 347 N CENTER ST SALT LAKE CITY, UT 84103-1622 [09-31-253-015-0000] COCHRAN, KATHLEEN L; TR 347 N CENTER ST SALT LAKE CITY, UT 84103-1622

[09-31-284-018-0000] INGOLD, JAMES & JUDITH; JT 201 S DOUGLAS ST SALT LAKE CITY, UT 84102-2610 [09-31-262-010-0000] NATIVE HOLDING COMPANY, LLC 219 E EIGHTH AVE SALT LAKE CITY, UT 84103-2521 [09-31-259-007-0000] IVERSON, VICKIE W 386 E EIGHTH AVE SALT LAKE CITY, UT 84103-2813

[09-31-280-012-0000] SMITH, PILAR P; TR 403 E EIGHTH AVE SALT LAKE CITY, UT 84103-2816 [09-31-284-001-0000] GARDNER, MARK E & MELISSA K; JT 406 E EIGHTH AVE SALT LAKE CITY, UT 84103-2815 [09-31-280-013-0000] CARSON, CHRISTINE A & MATZ, KERRY S; TC 409 E EIGHTH AVE SALT LAKE CITY, UT 84103-2816

[09-31-280-014-0000] WESTOVER, JESSIE 415 E EIGHTH AVE SALT LAKE CITY, UT 84103-2816

[09-31-284-006-0000] AMUSSEN, KATHERINE E; TR 416 E EIGHTH AVE SALT LAKE CITY, UT 84103-2815 [09-31-280-015-0000] DICKSON, MARY L 417 E EIGHTH AVE SALT LAKE CITY, UT 84103-2816

[09-31-284-007-0000] AMUSSEN, KATHERINE E; TR 422 E EIGHTH AVE SALT LAKE CITY, UT 84103-2815

[09-31-280-016-0000] GALLAGHER, BRIAN P & JOAN M; JT 427 E EIGHTH AVE SALT LAKE CITY, UT 84103-2816 [09-31-280-017-0000] BASS, BRENDA L 431 E EIGHTH AVE SALT LAKE CITY, UT 84103-2816

[09-31-280-018-0000] ROSE, PETER E 435 E EIGHTH AVE SALT LAKE CITY, UT 84103-2816 [09-31-284-008-0000] WEEKLEY, GEORGE M III & RITTER, JENNIFER J; JT 440 E EIGHTH AVE SALT LAKE CITY, UT 84103-2815 [09-31-284-011-0000] LAWRENCE, MATTHEW S & MILLYSA P; JT 511 E FIRST AVE #101 SALT LAKE CITY, UT 84103-5925

[09-31-280-006-0000] ILTIS, DAVID 1124 E FOURTH AVE SALT LAKE CITY, UT 84103-4123 [09-31-402-012-0000] ROOT, GERALD E 738 N HILLTOP RD SALT LAKE CITY, UT 84103-3310 [09-31-259-010-0000] SLOAN, AFTON L; TR 880 N LITTLE VALLEY RD SALT LAKE CITY, UT 84103-3730

[09-31-256-016-0000]
I H C HOSPITALS INC
201 S MAIN ST #1100
SALT LAKE CITY, UT 84111-0477

[09-31-256-017-0000]
I H C HOSPITALS INC
201 S MAIN ST #1100
SALT LAKE CITY, UT 84111-0477

[09-31-256-018-0000] I H C HOSPITALS INC 201 S MAIN ST #1100 SALT LAKE CITY, UT 84111-0477

[09-31-256-002-0000] IHC HOSITALS, INC 201 S MAIN ST #1100 SALT LAKE CITY, UT 84111-0477 [09-31-255-003-0000] IHC HOSPITALS INC 201 S MAIN ST #1100 SALT LAKE CITY, UT 84111-0477 [09-31-252-009-0000] IHC HOSPITALS INC 201 S MAIN ST #1100 SALT LAKE CITY, UT 84111-0477 [09-31-256-003-0000] IHC HOSPITALS, INC 201 S MAIN ST #1100 SALT LAKE CITY, UT 84111-0477

[09-31-256-004-0000] IHC HOSPITALS, INC 201 S MAIN ST #1100 SALT LAKE CITY, UT 84111-0477 [09-31-256-013-0000] IHC HOSPITALS, INC 201 S MAIN ST #1100 SALT LAKE CITY, UT 84111-0477

[09-31-256-014-0000] IHC HOSPITALS, INC 201 S MAIN ST #1100 SALT LAKE CITY, UT 84111-0477 [09-31-256-015-0000] IHC HOSPITALS, INC 201 S MAIN ST #1100 SALT LAKE CITY, UT 84111-0477 [09-31-256-012-0000] L D S HOSPITAL 201 S MAIN ST #1100 SALT LAKE CITY, UT 84111-0477

[09-31-259-001-0000] LATTER DAY SAINTS HOSPITAL 201 S MAIN ST #1100 SALT LAKE CITY, UT 84111-0477 [09-31-253-020-0000] JONES, GARY M & SHIRLEY G; TRS 361 E NINTH AVE SALT LAKE CITY, UT 84103-2819 [09-31-253-021-0000] WITTENBROOK, DENNIS & MAIA N; TC 363 E NINTH AVE SALT LAKE CITY, UT 84103-2819

[09-31-253-022-0000] PURNELL, BRENDA & MARK; TRS 367 E NINTH AVE SALT LAKE CITY, UT 84103-2819 [09-31-253-023-0000] WEIGHT, A STEVEN 369 E NINTH AVE SALT LAKE CITY, UT 84103-2819 [09-31-253-024-0000] TANNDER, DAVID W & LINDA J; JT 373 E NINTH AVE SALT LAKE CITY, UT 84103-2819

[09-31-253-025-0000] STEINER, ANDREW M & ELIZABETH H; JT 375 E NINTH AVE SALT LAKE CITY, UT 84103-2819 [09-31-253-008-0000] ALCOTT, LISA 379 E NINTH AVE SALT LAKE CITY, UT 84103-2819 [09-31-292-008-0000] ALEXANDER, LEE C; TR 407 E NINTH AVE SALT LAKE CITY, UT 84103-2847

[09-31-292-007-0000] RAGONE, RAY V 409 E NINTH AVE SALT LAKE CITY, UT 84103-2847

[09-31-292-006-0000] MCCONNELL, NANCY A & MCGUIRE, THOMAS E; JT 411 E NINTH AVE SALT LAKE CITY, UT 84103-2847 [09-31-292-005-0000] BUTLER, JEAN; TR 415 E NINTH AVE SALT LAKE CITY, UT 84103-2847

[09-31-292-004-0000] PALM, MARY J 417 E NINTH AVE #4 SALT LAKE CITY, UT 84103-3186 [09-31-280-008-0000] WOOLF, JAMES K 432 E NINTH AVE SALT LAKE CITY, UT 84103-2820 [09-31-284-017-0000] SCHUMANN, SONDRA K H; TR (SAH TR) 499 E NORTHMONT WY SALT LAKE CITY, UT 84103-3322

[09-31-284-020-0000] CORKLE, PATRICK M 1118 S OAK HILLS WY SALT LAKE CITY, UT 84108-2026 [09-31-288-010-0000] LAWRCO, INC PO BOX 11645 SALT LAKE CITY, UT 84147-0645 [09-31-276-003-0000] SALT LAKE CITY CORPORATION PO BOX 145455 SALT LAKE CITY, UT 84114-5455

[09-31-262-006-0000] BEAN, JAMES S PO BOX 3992 SALT LAKE CITY, UT 84110-3992 [09-31-261-006-0000] LI, ZHONG XIN & WU, MENG; JT 332 E SEVENTH AVE SALT LAKE CITY, UT 84103-2734 [09-31-261-007-0000] LUNOE, PETER C; ET AL 336 E SEVENTH AVE SALT LAKE CITY, UT 84103-2734

[09-31-259-023-0000] BAXTER, DONALD J & DEFREESE, AMY S; JT 351 E SEVENTH AVE SALT LAKE CITY, UT 84103-2737 [09-31-259-013-0000] JONSSON, JOLYN; TR 361 E SEVENTH AVE SALT LAKE CITY, UT 84103-2737 [09-31-262-011-0000] BUCKTHAL, DUSTIN G 368 E SEVENTH AVE SALT LAKE CITY, UT 84103-2736 [09-31-259-014-0000] MAHOOD, JAMES A 369 E SEVENTH AVE SALT LAKE CITY, UT 84103-2737 [09-31-259-015-0000] LINDSEY, WESLEY C 371 E SEVENTH AVE SALT LAKE CITY, UT 84103-2737 [09-31-259-016-0000] HILLS, ELOISE S. & NUNN, NANCY H. 381 E SEVENTH AVE SALT LAKE CITY, UT 84103-2737

[09-31-259-021-0000] PRIDDY, MICHAEL R & HARRIS, MARTY JO; JT 383 E SEVENTH AVE SALT LAKE CITY, UT 84103-2737 [09-31-259-022-0000] SOSTER, JERRY G & CATHERINE D; JT 385 E SEVENTH AVE SALT LAKE CITY, UT 84103-2737 [09-31-284-014-0000] KEENAN, HEATHER T 403 E SEVENTH AVE SALT LAKE CITY, UT 84103-2739

[09-31-284-015-0000] LOCKE, JUDITH; TR 407 E SEVENTH AVE SALT LAKE CITY, UT 84103-2739

[09-31-288-002-0000] KINGHORN, JAY S 410 E SEVENTH AVE SALT LAKE CITY, UT 84103-2738 [09-31-288-006-0000] KINGHORN, JAY S 410 E SEVENTH AVE SALT LAKE CITY, UT 84103-2738

[09-31-284-016-0000] BASSO, MATTHEW L & SMITH, ANGELA; JT 413 E SEVENTH AVE SALT LAKE CITY, UT 84103-2739 [09-31-288-003-0000] EVANS, STEWART & SPÁINHOWER, JERROLD V; JT 416 E SEVENTH AVE SALT LAKE CITY, UT 84103-2738 [09-31-288-007-0000] EVANS, WILLIAM S & SPAINHOWER, JERROLD V; 416 E SEVENTH AVE SALT LAKE CITY, UT 84103-2738

[09-31-288-008-0000] HOLMES, THOMAS R III 418 E SEVENTH AVE SALT LAKE CITY, UT 84103-2738 [09-31-288-009-0000] M ELENA JAMES MD PC 426 E SEVENTH AVE SALT LAKE CITY, UT 84103-2738 [09-31-284-019-0000] NEBEKER, DAVID E 437 E SEVENTH AVE SALT LAKE CITY, UT 84103-2739

SALT LAKE CITY, UT 84103-2731

[09-31-402-008-0000] WINKLER, AMY 321 E SIXTH AVE SALT LAKE CITY, UT 84103-2729 [09-31-402-010-0000] LIECHTY, SEYMOUR K & ARLENE M; TRS 327 E SIXTH AVE SALT LAKE CITY, UT 84103-2729 [09-31-403-002-0000] MILLER, CURTIN W & TIETJEN, TONI L; JT 353 E SIXTH AVE SALT LAKE CITY, UT 84103-2731

[09-31-403-003-0000] DIEZMA, CHRISTOPHE 361 E SIXTH AVE SALT LAKE CITY, UT 84103-2731 [09-31-403-004-0000] BUCKLEY, EVAN W & MONIQUE A; JT 367 E SIXTH AVE SALT LAKE CITY, UT 84103-2731 [09-31-403-005-0000] KEESEN, WILLIAM L & HOLLINGER, SHANNON M; JT 375 E SIXTH AVE

[09-31-426-003-0000] EVANS, RANDI K 403 E SIXTH AVE SALT LAKE CITY, UT 84103-2733 [09-31-280-007-0000] LAVASANI, TOORAN 793 E THIRTEENTH AVE SALT LAKE CITY, UT 84103-3326 [09-31-259-011-0000] VAN ORDEN, JOEL E, RICHARD T & LA VONNE T 1390 E THORNTON AVE SALT LAKE CITY, UT 84105-1611

[09-31-426-006-0000] OUYANG, MING & ELLEN J; TRS 466 E TWELFTH AVE SALT LAKE CITY, UT 84103-3225 [09-31-288-001-0000] 336 NORTH DUPLEX, LLC 4620 S WESTVIEW DR SALT LAKE CITY, UT 84124-5657 [09-31-426-010-0000] AVENUE PROPERTIES, LLC 39 E LONE HOLLOW SANDY, UT 84092

[09-31-280-001-0000] SMITH, HELENE K; TR 1555 W 4800 S TAYLORSVILLE, UT 84123-4209 [09-31-426-002-0000] WARD, STEPHEN M 2200 W SURREY RD TAYLORSVILLE, UT 84118 [09-31-426-007-0000] WARD, STEPHEN M 2200 W SURREY RD TAYLORSVILLE, UT 84118 [09-31-280-002-0000] TIETJEN, RENEE & DONNARAE; JT 9504 LIBERTY TREE LN VIENNA, VA 22182 [09-31-259-002-0000] OCONNOR, LU ANN M 4159 BRUNS AVE MADISON, WI 53714-1903 [09-31-252-009-0000] BENOWITZ BARRY MD 324 E 10TH AVE #250 Salt Lake City, UT 84103

[09-31-259-006-0000] EIGHTH AVENUE MEAT & GROCERY 376 E 8TH AVE Salt Lake City, UT 84103 [09-31-402-001-0000] APARTMENT HOUSE 318 N C ST Salt Lake City, UT 84103 [09-31-252-009-0000] UTAH HEART CLINIC 324 E 10TH AVE #206 Salt Lake City, UT 84103

[09-31-280-013-0000] K. S. MATZ 409 E 8TH AVE Salt Lake City, UT 84103

[09-31-256-016-0000] INTERMTN CARDIOVASCULAR ASSOC 370 E 9TH AVE #208 Salt Lake City, UT 84103 [09-31-252-009-0000] CHRISTIANSEN ROBERT M 324 E 10TH AVE #260 Salt Lake City, UT 84103

[09-31-252-009-0000] PEARL JAMES E MD 324 E 10TH AVE #170 Salt Lake City, UT 84103 [09-31-256-016-0000] THOMAS: DAVID S MD 370 E 9TH AVE #200 Salt Lake Clty, UT 84103

[09-31-256-016-0000] ROCKY MTN NEUROLOGICAL ASSOCIA 370 E 9TH AVE #106 Salt Lake City, UT 84103

[09-31-252-009-0000] COLON & RECTAL CENTER OF UTAH 324 E 10TH AVE #280 Salt Lake City, UT 84103 [09-31-252-009-0000] LANGELAND: FRED F, M.D. 324 E 10TH AVE #172 Salt Lake City, UT 84103 [09-31-252-009-0000] UTAH ARTHRITIS CLINIC PC 324 E 10TH AVE #250 Salt Lake City, UT 84103

[09-31-252-009-0000] WASATCH HEMATOLOGY ONCOLOGY AS 324 E 10TH AVE #274 Salt Lake City, UT 84103

[09-31-426-006-0000] OUYANG MING & ELLEN 421 E 6TH AVE Salt Lake City, UT 84103 [09-31-403-006-0000] ALF ENTERPRISES LC 385 E 6TH AVE Salt Lake City, UT 84103

[09-31-402-012-0000] ROOT GERALD E 301 N D ST Salt Lake City, UT 84103 [09-31-256-016-0000] AVENUES SPORTS THERAPHY REHAB 370 E 9TH AVE #201 Salt Lake City, UT 84103 [09-31-252-009-0000] CITY CREEK INTERNAL MEDICINE 324 E 10TH AVE #160 Salt Lake City, UT 84103

[09-31-256-016-0000] PERMANENT MAKEUP BY GAIL 370 E 9TH AVE #200 Salt Lake City, UT 84103 [09-31-252-009-0000] LEONARD LARRY G MD PC 324 E 10TH AVE #205 Salt Lake City, UT 84103 [09-31-262-009-0000] DOUGLAS BARNES PHOTOGRAPHY 335 N E ST Salt Lake City, UT 84103

[09-31-252-009-0000] LDS CAMPUS GASTROENTEROLOGY 324 E 10TH AVE #100 Salt Lake City, UT 84103 [09-31-252-009-0000] LDS CAMPUS UROLOGY 324 E 10TH AVE #178 Salt Lake City, UT 84103 [09-31-252-009-0000] AVENUES INTERNAL MEDICINE 324 E 10TH AVE #285 Salt Lake City, UT 84103

[09-31-256-016-0000] LDS CAMPUS ORTHOPEDICS 370 E 9TH AVE #205 Salt Lake City, UT 84103 [09-31-252-009-0000] BRYNER SURGERY SPECIALISTS 324 E 10TH AVE #224 Salt Lake City, UT 84103 [09-31-256-016-0000] BRIAN W FUKUSHIMA MD PC 440 N D ST #206 Salt Lake City, UT 84103 [09-31-256-016-0000] ANGELA KEEN MD 370 E 9TH AVE #200 Salt Lake City, UT 84103 [09-31-262-009-0000] PRIVATE REVOLUTIONS 335 N E ST Salt Lake City, UT 84103 [09-31-256-016-0000] JOHN F. FOLEY MD 370 E 9TH AVE #106 Salt Lake City, UT 84103

[09-31-256-016-0000] ROBERT M. MISKA, MD 370 E 9TH AVE #106 Salt Lake City, UT 84103 [09-31-426-009-0000] ART ETTINA 311 N F ST Salt Lake City, UT 84103 [09-31-256-016-0000] DAVID W. BRINTON, MD 440 N D ST #206 Salt Lake City, UT 84103

[09-31-426-004-0000] RASMUSSEN PROPERTIES 409 E 6TH AVE Salt Lake City, UT 84103 [09-31-402-013-0000] D ST TRI LLC 317 N D ST Salt Lake City, UT 84103 [09-31-252-009-0000] IHC HEALTH SERVICES, INC 324 E 10TH AVE #107 Salt Lake City, UT 84103

[09-31-256-016-0000] INTERMOUNTAIN CARDIAC IMAGING 440 N D ST #200 Salt Lake City, UT 84103 [09-31-252-009-0000] WILLIAM JOSEPH PECHE JR MD PLLC 324 E 10TH AVE #280 Salt Lake City, UT 84103 [09-31-252-009-0000] DAYNES EYE AND LASIK 324 E 10TH AVE #155 Salt Lake City, UT 84103

[09-31-256-016-0000] LEGACY MEDICAL PC 440 N D ST #210 Salt Lake City, UT 84103 [09-31-252-009-0000] AVENUES GI 324 E 10TH AVE #189 Salt Lake City, UT 84103 [09-31-280-018-0000] FLUIDTRACER INC 435 E 8TH AVE Salt Lake City, UT 84103

[09-31-252-009-0000] AVENUES MIDWIFERY & WOMENS HEALTH 324 E 10TH AVE #184 Salt Lake City, UT 84103 [09-31-253-008-0000] Residents 379 E 9TH AVE Salt Lake City, UT 84103-2819 [09-31-253-013-0000] Residents 463 N E ST Salt Lake City, UT 84103-2834

[09-31-253-014-0000] Residents 457 N E ST Salt Lake City, UT 84103-2834

[09-31-253-015-0000] Residents 383 E 9TH AVE Salt Lake City, UT 84103-2819 [09-31-253-015-0000] Residents 453 N E ST Salt Lake City, UT 84103-2834

[09-31-255-003-0000] Residents 380 N C ST Salt Lake City, UT 84103-0001 [09-31-256-017-0000] Residents 359 E 8TH AVE Salt Lake City, UT 84103-2895 [09-31-256-017-0000] Residents 430 N D ST Salt Lake City, UT 84103-2826

[09-31-259-001-0000] Residents 390 N D ST Salt Lake City, UT 84103-2749 [09-31-259-002-0000] Residents 386 N D ST Salt Lake City, UT 84103-2749 [09-31-259-003-0000] Residents 380 N D ST Salt Lake City, UT 84103-2749

[09-31-259-004-0000] Residents 372 N D ST Salt Lake City, UT 84103-2749 [09-31-259-004-0000] Residents 374 N D ST Salt Lake City, UT 84103-2749 [09-31-259-004-0000] Residents 376 N D ST Salt Lake City, UT 84103-2749 [09-31-259-007-0000] [09-31-259-008-0000] [09-31-259-009-0000] Residents Residents Residents 386 E 8TH AVE 390 E 8TH AVE 385 N E ST Salt Lake City, UT 84103-2813 Salt Lake City, UT 84103-2813 Salt Lake City, UT 84103-2754 [09-31-259-010-0000] [09-31-259-011-0000] [09-31-259-013-0000] Residents Residents Residents 373 N E ST 361 N E ST 361 E 7TH AVE Salt Lake City, UT 84103-2754 Salt Lake City, UT 84103-2754 Salt Lake City, UT 84103-2737 [09-31-259-014-0000] [09-31-259-015-0000] [09-31-259-016-0000] Residents Residents Residents 369 E 7TH AVE 371 E 7TH AVE 381 E 7TH AVE Salt Lake City, UT 84103-2737 Salt Lake City, UT 84103-2737 Salt Lake City, UT 84103-2737 [09-31-259-023-0000] [09-31-259-023-0000] [09-31-261-001-0000] Residents Residents Residents 352 N D ST 351 E 7TH AVE 340 N C ST Salt Lake City, UT 84103-2737 Salt Lake City, UT 84103-2749 Salt Lake City, UT 84103-2740 [09-31-261-002-0000] [09-31-261-003-0000] [09-31-261-004-0000] Residents Residents Residents 334 N C ST 330 N C ST 326 N C ST Salt Lake City, UT 84103-2740 Salt Lake City, UT 84103-2740 Salt Lake City, UT 84103-2740 [09-31-261-006-0000] [09-31-261-007-0000] [09-31-261-005-0000] Residents Residents Residents 332 E 7TH AVE 336 E 7TH AVE 324 E 7TH AVE Salt Lake City, UT 84103-2734 Salt Lake City, UT 84103-2734 Salt Lake City, UT 84103-2734 [09-31-261-009-0000] [09-31-261-010-0000] [09-31-261-008-0000] Residents Residents Residents 333 N D ST 327 N D ST 321 N D ST Salt Lake City, UT 84103-2747 Salt Lake City, UT 84103-2747 Salt Lake City, UT 84103-2747 [09-31-262-001-0000] [09-31-262-001-0000] [09-31-262-001-0000] Residents Residents Residents 354 E 7TH AVE 340 N D ST 352 E 7TH AVE Salt Lake City, UT 84103-2746 Salt Lake City, UT 84103-2736 Salt Lake City, UT 84103-2736 [09-31-262-003-0000] [09-31-262-004-0000] [09-31-262-002-0000] Residents Residents Residents 334 N D ST 326 N D ST 324 N D ST Salt Lake City, UT 84103-2746 Salt Lake City, UT 84103-2746 Salt Lake City, UT 84103-2746

[09-31-262-006-0000] Residents 372 E 7TH AVE Salt Lake City, UT 84103-2736 [09-31-262-007-0000] Residents 339 N E ST Salt Lake City, UT 84103-2753

[09-31-262-008-0000] Residents 337 N E ST Salt Lake City, UT 84103-2753 [09-31-262-010-0000]
Residents
331 N E ST
Salt Lake City, UT 84103-2753

[09-31-280-001-0000]
Residents
408 E 9TH AVE
Salt Lake City, UT 84103-2820

[09-31-280-002-0000]
Residents
434 N E ST
Salt Lake City, UT 84103-2832

[09-31-280-005-0000] Residents 420 N E ST Salt Lake City, UT 84103-2832

[09-31-280-007-0000] Residents 426 E 9TH AVE Salt Lake City, UT 84103-2820

[09-31-280-011-0000] Residents 417 N F ST Salt Lake City, UT 84103-2838

[09-31-280-015-0000] Residents 417 E 8TH AVE Salt Lake City, UT 84103-2816

[09-31-284-001-0000] Residents 406 E 8TH AVE Salt Lake City, UT 84103-2815

[09-31-284-005-0000] Residents 364 N E ST Salt Lake City, UT 84103-2755

[09-31-284-008-0000] Residents 440 E 8TH AVE Salt Lake City, UT 84103-2815 [09-31-262-011-0000] Residents 368 E 7TH AVE Salt Lake City, UT 84103-2736

[09-31-280-001-0000] Residents 438 N E ST Salt Lake City, UT 84103-2832

[09-31-280-003-0000] Residents 426 N E ST Salt Lake City, UT 84103-2832

[09-31-280-006-0000] Residents 418 E 9TH AVE Salt Lake City, UT 84103-2820

[09-31-280-008-0000] Residents 432 E 9TH AVE Salt Lake City, UT 84103-2820

[09-31-280-012-0000] Residents 403 E 8TH AVE Salt Lake City, UT 84103-2816

[09-31-280-016-0000] Residents 427 E 8TH AVE Salt Lake City, UT 84103-2816

[09-31-284-002-0000] Residents 384 N E ST Salt Lake City, UT 84103-2755

[09-31-284-006-0000] Residents 416 E 8TH AVE Salt Lake City, UT 84103-2815

[09-31-284-009-0000] Residents⁻ 387 N F ST Salt Lake City, UT 84103-2756 [09-31-280-002-0000] Residents 430 N E ST Salt Lake City, UT 84103-2832

Salt Lake City, UT 84103-2851

[09-31-276-003-0000]

Residents

455 N F ST

[09-31-280-004-0000] Residents 424 N E ST Salt Lake City, UT 84103-2832

[09-31-280-007-0000] Residents 422 E 9TH AVE Salt Lake City, UT 84103-2820

[09-31-280-010-0000] Residents 423 N F ST Salt Lake City, UT 84103-2838

[09-31-280-014-0000] Residents 415 E 8TH AVE Salt Lake City, UT 84103-2816

[09-31-280-017-0000] Residents 431 E 8TH AVE Salt Lake City, UT 84103-2816

[09-31-284-004-0000] Residents 372 N E ST Salt Lake City, UT 84103-2755

[09-31-284-007-0000] Residents 422 E 8TH AVE Salt Lake City, UT 84103-2815

[09-31-284-010-0000] Residents 383 N F ST Salt Lake City, UT 84103-2756

[09-31-284-011-0000] [09-31-284-012-0000] [09-31-284-013-0000] Residents Residents Residents 377 N F ST 375 N F ST 365 N F ST Salt Lake City, UT 84103-2756 Salt Lake City, UT 84103-2756 Salt Lake City, UT 84103-2756 [09-31-284-013-0000] [09-31-284-014-0000] [09-31-284-015-0000] Residents Residents Residents 367 N F ST 403 E 7TH AVE 407 E 7TH AVE Salt Lake City, UT 84103-2756 Salt Lake City, UT 84103-2739 Salt Lake City, UT 84103-2739 [09-31-284-016-0000] [09-31-284-017-0000] [09-31-284-018-0000] Residents Residents Residents 413 E 7TH AVE 415 E 7TH AVE 423 E 7TH AVE Salt Lake City, UT 84103-2739 Salt Lake City, UT 84103-2739 Salt Lake City, UT 84103-2739 [09-31-284-019-0000] [09-31-284-020-0000] [09-31-284-021-0000] Residents Residents Residents 439 E 7TH AVE 380 N E ST 437 E 7TH AVE Salt Lake City, UT 84103-2739 Salt Lake City, UT 84103-2739 Salt Lake City, UT 84103-2755 [09-31-288-001-0000] [09-31-288-004-0000] [09-31-288-005-0000] Residents Residents Residents 336 N E ST 322 N E ST 318 N E ST Salt Lake City, UT 84103-2752 Salt Lake City, UT 84103-2752 Salt Lake City, UT 84103-2752 [09-31-288-007-0000] [09-31-288-008-0000] [09-31-288-009-0000] Residents Residents Residents 416 E 7TH AVE 418 E 7TH AVE 426 E 7TH AVE Salt Lake City, UT 84103-2738 Salt Lake City, UT 84103-2738 Salt Lake City, UT 84103-2738 [09-31-288-010-0000] [09-31-288-010-0000] [09-31-288-012-0000] Residents Residents Residents 430 E 7TH AVE 432 E 7TH AVE 323 N F ST Salt Lake City, UT 84103-2738 Salt Lake City, UT 84103-2738 Salt Lake City, UT 84103-3057 [09-31-292-003-0000] [09-31-292-003-0000] [09-31-288-012-0000] Residents Residents Residents 407 E 9TH AVE 409 E 9TH AVE 325 N F ST Salt Lake City, UT 84103-3057 Salt Lake City, UT 84103-2847 Salt Lake City, UT 84103-2847 [09-31-292-003-0000] [09-31-292-003-0000] [09-31-292-003-0000] Residents Residents Residents 411 E 9TH AVE 415 E 9TH AVE 417 E 9TH AVE

[09-31-292-003-0000] Residents 419 E 9TH AVE Salt Lake City, UT 84103-2847

Salt Lake City, UT 84103-2847

[09-31-292-003-0000] Residents 421 E 9TH AVE Salt Lake City, UT 84103-2847

Salt Lake City, UT 84103-2847

[09-31-292-003-0000] Residents 423 E 9TH AVE Salt Lake City, UT 84103-2847

Salt Lake City, UT 84103-2847

[09-31-292-003-0000] [09-31-292-003-0000] [09-31-292-003-0000] Residents Residents Residents 462 N E ST 464 N E ST 468 N E ST Salt Lake City, UT 84103-2850 Salt Lake City, UT 84103-2850 Salt Lake City, UT 84103-2850 [09-31-292-003-0000] [09-31-292-003-0000] [09-31-292-003-0000] Residents Residents Residents 470 N E ST 474 N E ST 478 N E ST Salt Lake City, UT 84103-2850 Salt Lake City, UT 84103-2850 Salt Lake City, UT 84103-2850 [09-31-292-003-0000] [09-31-292-003-0000] [09-31-292-004-0000] Residents Residents Residents 480 N E ST 482 N E ST 407 E 9TH AVE Salt Lake City, UT 84103-2850 Salt Lake City, UT 84103-2850 Salt Lake City, UT 84103-2847 [09-31-292-004-0000] [09-31-292-004-0000] [09-31-292-004-0000] Residents Residents Residents 411 E 9TH AVE 415 E 9TH AVE 409 E 9TH AVE Salt Lake City, UT 84103-2847 Salt Lake City, UT 84103-2847 Salt Lake City, UT 84103-2847 [09-31-292-004-0000] [09-31-292-004-0000] [09-31-292-004-0000] Residents Residents Residents 417 E 9TH AVE 419 E 9TH AVE 421 E 9TH AVE Salt Lake City, UT 84103-2847 Salt Lake City, UT 84103-2847 Salt Lake City, UT 84103-2847 [09-31-292-004-0000] [09-31-292-004-0000] [09-31-292-004-0000] Residents Residents Residents 423 E 9TH AVE 462 N E ST 464 N E ST Salt Lake City, UT 84103-2847 Salt Lake City, UT 84103-2850 Salt Lake City, UT 84103-2850 [09-31-292-004-0000] [09-31-292-004-0000] [09-31-292-004-0000] Residents Residents Residents 468 N E ST 470 N E ST 474 N E ST Salt Lake City, UT 84103-2850 Salt Lake City, UT 84103-2850 Salt Lake City, UT 84103-2850 [09-31-292-004-0000] [09-31-292-004-0000] [09-31-292-004-0000] Residents Residents Residents 480 N E ST 482 N E ST 478 N E ST Salt Lake City, UT 84103-2850 Salt Lake City, UT 84103-2850 Salt Lake City, UT 84103-2850 [09-31-292-005-0000] [09-31-292-005-0000] [09-31-292-005-0000] Residents Residents Residents 407 E 9TH AVE 409 E 9TH AVE 411 E 9TH AVE Salt Lake City, UT 84103-2847 Salt Lake City, UT 84103-2847 Salt Lake City, UT 84103-2847

[09-31-292-005-0000] Residents 415 E 9TH AVE Salt Lake City, UT 84103-2847 [09-31-292-005-0000] Residents 417 E 9TH AVE Salt Lake City, UT 84103-2847 [09-31-292-005-0000] Residents 419 E 9TH AVE Salt Lake City, UT 84103-2847

[09-31-292-005-0000] [09-31-292-005-0000] [09-31-292-005-0000] Residents Residents Residents 421 E 9TH AVE 423 E 9TH AVE 462 N E ST Salt Lake City, UT 84103-2847 Salt Lake City, UT 84103-2847 Salt Lake City, UT 84103-2850 [09-31-292-005-0000] [09-31-292-005-0000] [09-31-292-005-0000] Residents Residents Residents 464 N E ST 468 N E ST 470 N E ST Salt Lake City, UT 84103-2850 Salt Lake City, UT 84103-2850 Salt Lake City, UT 84103-2850 [09-31-292-005-0000] [09-31-292-005-0000] [09-31-292-005-0000] Residents Residents Residents 478 N E ST 480 N E ST 474 N E ST Salt Lake City, UT 84103-2850 Salt Lake City, UT 84103-2850 Salt Lake City, UT 84103-2850 [09-31-292-005-0000] [09-31-292-006-0000] [09-31-292-006-0000] Residents Residents Residents 482 N E ST 407 E 9TH AVE 409 E 9TH AVE Salt Lake City, UT 84103-2850 Salt Lake City, UT 84103-2847 Salt Lake City, UT 84103-2847 [09-31-292-006-0000] [09-31-292-006-0000] [09-31-292-006-0000] Residents Residents Residents 411 E 9TH AVE 415 E 9TH AVE 417 E 9TH AVE Salt Lake City, UT 84103-2847 Salt Lake City, UT 84103-2847 Salt Lake City, UT 84103-2847 [09-31-292-006-0000] [09-31-292-006-0000] [09-31-292-006-0000] Residents Residents Residents 419 E 9TH AVE 421 E 9TH AVE 423 E 9TH AVE Salt Lake City, UT 84103-2847 Salt Lake City, UT 84103-2847 Salt Lake City, UT 84103-2847 [09-31-292-006-0000] [09-31-292-006-0000] [09-31-292-006-0000] Residents Residents Residents 462 N E ST 464 N E ST 468 N E ST Salt Lake City, UT 84103-2850 Salt Lake City, UT 84103-2850 Salt Lake City, UT 84103-2850 [09-31-292-006-0000] [09-31-292-006-0000] [09-31-292-006-0000] Residents Residents Residents 474 N E ST 470 N E ST 478 N E ST Salt Lake City, UT 84103-2850 Salt Lake City, UT 84103-2850 Salt Lake City, UT 84103-2850 [09-31-292-006-0000] [09-31-292-007-0000] [09-31-292-006-0000] Residents Residents Residents 480 N E ST 482 N E ST 407 E 9TH AVE Salt Lake City, UT 84103-2847 Salt Lake City, UT 84103-2850 Salt Lake City, UT 84103-2850

[09-31-292-007-0000] Residents 409 E 9TH AVE Salt Lake City, UT 84103-2847 [09-31-292-007-0000] Residents 411 E 9TH AVE Salt Lake City, UT 84103-2847 [09-31-292-007-0000] Residents 415 E 9TH AVE Salt Lake City, UT 84103-2847 [09-31-292-007-0000] [09-31-292-007-0000] [09-31-292-007-0000] Residents Residents Residents 417 E 9TH AVE 419 E 9TH AVE 421 E 9TH AVE Salt Lake City, UT 84103-2847 Salt Lake City, UT 84103-2847 Salt Lake City, UT 84103-2847 [09-31-292-007-0000] [09-31-292-007-0000] [09-31-292-007-0000] Residents Residents Residents 423 E 9TH AVE 462 N E ST 464 N E ST Salt Lake City, UT 84103-2847 Salt Lake City, UT 84103-2850 Salt Lake City, UT 84103-2850 [09-31-292-007-0000] [09-31-292-007-0000] [09-31-292-007-0000] Residents Residents Residents 470 N E ST 468 N E ST 474 N E ST Salt Lake City, UT 84103-2850 Salt Lake City, UT 84103-2850 Salt Lake City, UT 84103-2850 [09-31-292-007-0000] [09-31-292-007-0000] [09-31-292-007-0000] Residents Residents Residents 480 N E ST 482 N E ST 478 N E ST Salt Lake City, UT 84103-2850 Salt Lake City, UT 84103-2850 Salt Lake City, UT 84103-2850 [09-31-292-008-0000] [09-31-292-008-0000] [09-31-292-008-0000] Residents Residents Residents 407 E 9TH AVE 409 E 9TH AVE 411 E 9TH AVE Salt Lake City, UT 84103-2847 Salt Lake City, UT 84103-2847 Salt Lake City, UT 84103-2847 [09-31-292-008-0000] [09-31-292-008-0000] [09-31-292-008-0000] Residents Residents Residents 415 E 9TH AVE 417 E 9TH AVE 419 E 9TH AVE Salt Lake City, UT 84103-2847 Salt Lake City, UT 84103-2847 Salt Lake City, UT 84103-2847 [09-31-292-008-0000] [09-31-292-008-0000] [09-31-292-008-0000] Residents Residents Residents 421 E 9TH AVE 423 E 9TH AVE 462 N E ST Salt Lake City, UT 84103-2847 Salt Lake City, UT 84103-2847 Salt Lake City, UT 84103-2850 [09-31-292-008-0000] [09-31-292-008-0000] [09-31-292-008-0000] Residents Residents Residents 468 N E ST 470 N E ST 464 N E ST Salt Lake City, UT 84103-2850 Salt Lake City, UT 84103-2850 Salt Lake City, UT 84103-2850 [09-31-292-008-0000] [09-31-292-008-0000] [09-31-292-008-0000] Residents Residents Residents 474 N E ST 478 N E ST 480 N E ST Salt Lake City, UT 84103-2850 Salt Lake City, UT 84103-2850 Salt Lake City, UT 84103-2850

[09-31-292-008-0000] Residents 482 N E ST Salt Lake City, UT 84103-2850 [09-31-292-011-0000] Residents 407 E 9TH AVE Salt Lake City, UT 84103-2847 [09-31-292-011-0000] Residents 409 E 9TH AVE Salt Lake City, UT 84103-2847

[09-31-292-011-0000] [09-31-292-011-0000] [09-31-292-011-0000] Residents Residents Residents 411 E 9TH AVE 415 E 9TH AVE 417 E 9TH AVE Salt Lake City, UT 84103-2847 Salt Lake City, UT 84103-2847 Salt Lake City, UT 84103-2847 [09-31-292-011-0000] [09-31-292-011-0000] [09-31-292-011-0000] Residents Residents Residents 419 E 9TH AVE 421 E 9TH AVE 423 E 9TH AVE Salt Lake City, UT 84103-2847 Salt Lake City, UT 84103-2847 Salt Lake City, UT 84103-2847 [09-31-292-011-0000] [09-31-292-011-0000] [09-31-292-011-0000] Residents Residents Residents 462 N E ST 464 N E ST 468 N E ST Salt Lake City, UT 84103-2850 Salt Lake City, UT 84103-2850 Salt Lake City, UT 84103-2850 [09-31-292-011-0000] [09-31-292-011-0000] [09-31-292-011-0000] Residents Residents Residents 478 N E ST 470 N E ST 474 N E ST Salt Lake City, UT 84103-2850 Salt Lake City, UT 84103-2850 Salt Lake City, UT 84103-2850 [09-31-292-011-0000] [09-31-292-011-0000] [09-31-292-012-0000] Residents Residents Residents 480 N E ST 482 N E ST 407 E 9TH AVE Salt Lake City, UT 84103-2850 Salt Lake City, UT 84103-2850 Salt Lake City, UT 84103-2847 [09-31-292-012-0000] [09-31-292-012-0000] [09-31-292-012-0000] Residents Residents Residents 411 E 9TH AVE 415 E 9TH AVE 409 E 9TH AVE Salt Lake City, UT 84103-2847 Salt Lake City, UT 84103-2847 Salt Lake City, UT 84103-2847 [09-31-292-012-0000] [09-31-292-012-0000] [09-31-292-012-0000] Residents Residents Residents 419 E 9TH AVE 421 E 9TH AVE 417 E 9TH AVE Salt Lake City, UT 84103-2847 Salt Lake City, UT 84103-2847 Salt Lake City, UT 84103-2847 [09-31-292-012-0000] [09-31-292-012-0000] [09-31-292-012-0000] Residents Residents Residents 423 E 9TH AVE 462 N E ST 464 N E ST Salt Lake City, UT 84103-2850 Salt Lake City, UT 84103-2850 Salt Lake City, UT 84103-2847 [09-31-292-012-0000] [09-31-292-012-0000] [09-31-292-012-0000] Residents Residents Residents 470 N E ST 474 N E ST 468 N E ST Salt Lake City, UT 84103-2850 Salt Lake City, UT 84103-2850 Salt Lake City, UT 84103-2850

 [09-31-292-012-0000]
 [09-31-292-012-0000]

 Residents
 Residents

 478 N E ST
 480 N E ST

 Salt Lake City, UT 84103-2850
 Salt Lake City, UT 84103-2850

[09-31-292-012-0000]

Salt Lake City, UT 84103-2850

Residents

482 N E ST

[09-31-292-013-0000] [09-31-292-013-0000] [09-31-292-013-0000] Residents Residents Residents 407 E 9TH AVE 409 E 9TH AVE 411 E 9TH AVE Salt Lake City, UT 84103-2847 Salt Lake City, UT 84103-2847 Salt Lake City, UT 84103-2847 [09-31-292-013-0000] [09-31-292-013-0000] [09-31-292-013-0000] Residents Residents Residents 415 E 9TH AVE 417 E 9TH AVE 419 E 9TH AVE Salt Lake City, UT 84103-2847 Salt Lake City, UT 84103-2847 Salt Lake City, UT 84103-2847 [09-31-292-013-0000] [09-31-292-013-0000] [09-31-292-013-0000] Residents Residents Residents 421 E 9TH AVE 423 E 9TH AVE 462 N E ST Salt Lake City, UT 84103-2847 Salt Lake City, UT 84103-2847 Salt Lake City, UT 84103-2850 [09-31-292-013-0000] [09-31-292-013-0000] [09-31-292-013-0000] Residents Residents Residents 468 N E ST 470 N E ST 464 N E ST Salt Lake City, UT 84103-2850 Salt Lake City, UT 84103-2850 Salt Lake City, UT 84103-2850 [09-31-292-013-0000] [09-31-292-013-0000] [09-31-292-013-0000] Residents Residents Residents 474 N E ST 478 N E ST 480 N E ST Salt Lake City, UT 84103-2850 Salt Lake City, UT 84103-2850 Salt Lake City, UT 84103-2850 [09-31-292-013-0000] [09-31-292-014-0000] [09-31-292-014-0000] Residents Residents Residents 482 N E ST 407 E 9TH AVE 409 E 9TH AVE Salt Lake City, UT 84103-2850 Salt Lake City, UT 84103-2847 Salt Lake City, UT 84103-2847 [09-31-292-014-0000] [09-31-292-014-0000] [09-31-292-014-0000] Residents Residents Residents 411 E 9TH AVE 415 E 9TH AVE 417 E 9TH AVE Salt Lake City, UT 84103-2847 Salt Lake City, UT 84103-2847 Salt Lake City, UT 84103-2847 [09-31-292-014-0000] [09-31-292-014-0000] [09-31-292-014-0000] Residents Residents Residents 421 E 9TH AVE 423 E 9TH AVE 419 E 9TH AVE Salt Lake City, UT 84103-2847 Salt Lake City, UT 84103-2847 Salt Lake City, UT 84103-2847 [09-31-292-014-0000] [09-31-292-014-0000] [09-31-292-014-0000] Residents Residents Residents 462 N E ST 464 N E ST 468 N E ST Salt Lake City, UT 84103-2850 Salt Lake City, UT 84103-2850 Salt Lake City, UT 84103-2850

 [09-31-292-014-0000]
 [09-31-292-014-0000]
 [09-31-292-014-0000]

 Residents
 Residents
 Residents

 470 N E ST
 474 N E ST
 478 N E ST

 Salt Lake City, UT 84103-2850
 Salt Lake City, UT 84103-2850
 Salt Lake City, UT 84103-2850

[09-31-292-014-0000] [09-31-292-014-0000] [09-31-292-015-0000] Residents Residents Residents 480 N E ST 482 N E ST 407 E 9TH AVE Salt Lake City, UT 84103-2850 Salt Lake City, UT 84103-2850 Salt Lake City, UT 84103-2847 [09-31-292-015-0000] [09-31-292-015-0000] [09-31-292-015-0000] Residents Residents Residents 411 E 9TH AVE 415 E 9TH AVE 409 E 9TH AVE Salt Lake City, UT 84103-2847 Salt Lake City, UT 84103-2847 Salt Lake City, UT 84103-2847 [09-31-292-015-0000] [09-31-292-015-0000] [09-31-292-015-0000] Residents Residents Residents 417 E 9TH AVE 419 E 9TH AVE 421 E 9TH AVE Salt Lake City, UT 84103-2847 Sait Lake City, UT 84103-2847 Salt Lake City, UT 84103-2847 [09-31-292-015-0000] [09-31-292-015-0000] [09-31-292-015-0000] Residents Residents Residents 462 N E ST 423 E 9TH AVE 464 N E ST Salt Lake City, UT 84103-2847 Salt Lake City, UT 84103-2850 Salt Lake City, UT 84103-2850 [09-31-292-015-0000] [09-31-292-015-0000] [09-31-292-015-0000] Residents Residents Residents 468 N E ST 470 N E ST 474 N E ST Salt Lake City, UT 84103-2850 Salt Lake City, UT 84103-2850 Salt Lake City, UT 84103-2850 [09-31-292-015-0000] [09-31-292-015-0000] [09-31-292-015-0000] Residents Residents Residents 480 N E ST 482 N E ST 478 N E ST Salt Lake City, UT 84103-2850 Salt Lake City, UT 84103-2850 Salt Lake City, UT 84103-2850 [09-31-292-016-0000] [09-31-292-016-0000] [09-31-292-016-0000] Residents Residents Residents 409 E 9TH AVE 411 E 9TH AVE **407 E 9TH AVE** Salt Lake City, UT 84103-2847 Salt Lake City, UT 84103-2847 Salt Lake City, UT 84103-2847 [09-31-292-016-0000] [09-31-292-016-0000] [09-31-292-016-0000] Residents Residents Residents 415 E 9TH AVE 417 E 9TH AVE 419 E 9TH AVE Salt Lake City, UT 84103-2847 Salt Lake City, UT 84103-2847 Salt Lake City, UT 84103-2847 [09-31-292-016-0000] [09-31-292-016-0000] [09-31-292-016-0000] Residents Residents Residents 462 N E ST **421 E 9TH AVE** 423 E 9TH AVE Salt Lake City, UT 84103-2847 Salt Lake City, UT 84103-2850 Salt Lake City, UT 84103-2847

[09-31-292-016-0000] Residents 464 N E ST Salt Lake City, UT 84103-2850 [09-31-292-016-0000] Residents 468 N E ST Salt Lake City, UT 84103-2850 [09-31-292-016-0000] Residents 470 N E ST Salt Lake City, UT 84103-2850

[09-31-292-016-0000] [09-31-292-016-0000] [09-31-292-016-0000] Residents Residents Residents 474 N E ST 478 N E ST 480 N E ST Salt Lake City, UT 84103-2850 Salt Lake City, UT 84103-2850 Salt Lake City, UT 84103-2850 [09-31-292-016-0000] [09-31-402-007-0000] [09-31-402-008-0000] Residents Residents Residents 482 N E ST 313 E 6TH AVE 321 E 6TH AVE Salt Lake City, UT 84103-2850 Salt Lake City, UT 84103-2729 Salt Lake City, UT 84103-2729 [09-31-402-009-0000] [09-31-402-009-0000] [09-31-402-010-0000] Residents Residents Residents 323 E 6TH AVE 325 E 6TH AVE 327 E 6TH AVE Salt Lake City, UT 84103-2729 Salt Lake City, UT 84103-2729 Salt Lake City, UT 84103-2729 [09-31-402-011-0000] [09-31-403-001-0000] [09-31-403-001-0000] Residents Residents Residents 320 N D ST 333 E 6TH AVE 320 N D ST #REAR Salt Lake City, UT 84103-2729 Salt Lake City, UT 84103-2746 Salt Lake City, UT 84103-2746 [09-31-403-002-0000] [09-31-403-003-0000] [09-31-403-004-0000] Residents Residents Residents 361 E 6TH AVE 367 E 6TH AVE 353 E 6TH AVE Salt Lake City, UT 84103-2731 Salt Lake City, UT 84103-2731 Salt Lake City, UT 84103-2731 [09-31-403-005-0000] [09-31-403-007-0000] [09-31-403-007-0000] Residents Residents Residents 375 E 6TH AVE 321 N E ST 323 N E ST Salt Lake City, UT 84103-2731 Salt Lake City, UT 84103-2753 Salt Lake City, UT 84103-2753 [09-31-403-008-0000] [09-31-403-009-0000] [09-31-403-010-0000] Residents Residents Residents 313 N E ST 307 N E ST 303 N E ST Salt Lake City, UT 84103-2753 Salt Lake City, UT 84103-2753 Salt Lake City, UT 84103-2753 [09-31-426-002-0000] [09-31-403-010-0000] [09-31-426-001-0000] Residents Residents Residents 316 N E ST 310 N E ST 389 E 6TH AVE Salt Lake City, UT 84103-2731 Salt Lake City, UT 84103-2752 Salt Lake City, UT 84103-2752 [09-31-426-002-0000] [09-31-426-003-0000] [09-31-426-004-0000] Residents Residents Residents 310 N E ST #REAR 403 E 6TH AVE 411 E 6TH AVE Salt Lake City, UT 84103-2733 Salt Lake City, UT 84103-2779 Salt Lake City, UT 84103-2752

[09-31-426-005-0000] Residents 417 E 6TH AVE Salt Lake City, UT 84103-2733 [09-31-426-005-0000] Residents 419 E 6TH AVE Salt Lake City, UT 84103-2733 [09-31-426-007-0000] Residents 425 E 6TH AVE Salt Lake City, UT 84103-2733 [09-31-426-008-0000] Residents 315 N F ST Salt Lake City, UT 84103-3057

[09-31-426-010-0000] Residents 437 E 6TH AVE Salt Lake City, UT 84103-2733

[09-31-253-022-0000] Residents 367 E 9TH AVE Salt Lake City, UT 84103

[09-31-253-025-0000] Residents 375 E 9TH AVE Salt Lake City, UT 84103 [09-31-426-008-0000] Residents 317 N F ST Salt Lake City, UT 84103-3057

[09-31-253-020-0000] Residents 361 E 9TH AVE Salt Lake City, UT 84103

[09-31-253-023-0000] Residents 369 E 9TH AVE Salt Lake City, UT 84103 [09-31-426-010-0000] Residents 435 E 6TH AVE Salt Lake City, UT 84103-2733

[09-31-253-021-0000] Residents 363 E 9TH AVE Salt Lake City, UT 84103-2819

[09-31-253-024-0000] Residents 373 E 9TH AVE Salt Lake City, UT 84103 **5.A. Postmark of Planning Commission Notice**

Salt Lake City Planning Commission 451 S State Street, Room 406 PO Box 145480 Salt Lake City, Utah 84114 5480

RETURN SERVICE REQUESTED

STATE MAIL SVCS DA/DB/2010 04:194



NOTICE OF HEARING

行い口

Entrans Company

o sin kin kisa Masaa tahin, sebita di pelintika ambaliki di 1904 - Sala di Baranda, di masaa di masaa di kama 1988 - Janas Baranda, kina baranda di kamada di masaa di masaa

-41--642688

INFORMATION TO APPLICANTS AND CITIZENS

- 1. Attendance: Applicant or representative must be present during the meeting or the case will not be reviewed.
- 2. Decision Making Process: Planning Commission will review one case at a time and receive information from the applicant, professional staff, adjoining neighbors and citizens. After reviewing the case, the Planning Commission will deliberate on the case in executive session. No additional testimony will be accepted during the executive session, unless requested by the Commission for clarification purposes. The Planning Commission will make their decision by making a motion, second, discussion and majority vote by the Commission.
- 3. Appeals process: Any person aggrieved by any decision Planning Commission may appeal that decision to the Salt Lake City Land Use Appeals Board within thirty (1' re Planning Commission final decision.
- 4. Meeting notices: Meeting notices are made availal. , ance. If persons wish-to-submit written comments they Commissioners to consider those written comments. Comments should be sent to:

Salt Lake City Planning Commission PO Box 145480 Salt Lake City, UT 84114-5480

Physical Address: 451 S State Street, Room 406 Salt Lake City, UT 84111

NOTE: Please turn off cellular phones during the meeting. We comply with all ADA guidelines. People with disabilities may make requests for reasonable accommodation no later than 48 hours in advance in order to attend this meeting. Accommodations may include alternate formats, interpreters, and other auxiliary aids. This is an accessible facility. For questions, requests, or additional information, please contact the Planning Commission Secretary at 535-6171 regarding this agenda or ADA accommodations. TDD 535-6220.

SALT LAKE CITY PLANNING COMMISSION MEETING AGENDA

In Room 326 of the City & County Building at 451 South State Street

Wednesday, August 11, 2010 at 5:45 p.m.

The field trip is scheduled to leave at 4:00 p.m. Dinner will be served to the Planning Commission and staff at 5:00 p.m. in Room 126. Work Session—The Planning Commission may discuss project updates and minor administrative matters. This portion of the meeting is open to the public for

Approval of Minutes from July 14, 2010 and July 28, 2010.

Report of the Chair and Vice Chair Report of the Director
Public Hearings Public Hearings

- 1. PLNPCM2010-00448 & PLNPCM2010-00461 YNC Yalecrest Neighborhood Character Overlay District - A request by the Salt Lake City Council to amend the Salt Lake City Zoning Ordinance and Map. The proposed zoning text amendment will create a new overlay district to limit demolition of homes that define the character of the Yalecrest neighborhood and preserve existing streetscape building setbacks. The proposed zoning map amendment will apply the YNC Yalecrest Neighborhood Character Overlay District to property located approximately between Sunnyside Avenue and 1300 South, and between 1900 East and 1300 East. The property affected is located in Council District 5, represented by Jill Remington Love, and Council District 6, represented by J.T. Martin. (Staff contact: Wayne Mills at 801-535-7282 or wayne.mills@slcgov.com, or Michael Maloy at 801-535-7118 or michael.maloy@slcgov.com)
- 2. Solei Cove Planned Development A request by Craig Anderson, representing Sequoia Development, to construct an eight-lot residential planned development located at approximately 2178 East 1700 South. The property is zoned R-1/7,000 Single-Family Residential District. The property is located within Council District represented by Søren Simonsen. (Staff contact: Michael Maloy at 801-535-7118 or michael.maloy@slcgov.com)
 - a. PLNPCM2010-00154 Solei Cove Subdivision A request for preliminary approval for an eight lot residential subdivision.
 - b. PLNSUB2010-00301 Solei Cove Planned Development A request for a planned development of eight single-family residential lots with one of those lots being a flag lot. Flag lots are only allowed in the R-1/7,000 zoning district through the planned development process.
- 3. Hatch Family Chocolates Development Project A request by Steve Hatch for various approvals which would allow for the relocation of Hatch Family Chocolates to the former 8th Avenue Market. The property is located at approximately 376 8th Avenue in Council District 3, represented by Stan Penfold. (Staff contact: Ray Milliner at 801-535-7645 or ray.milliner@slcgov.com)
 - a. <u>PLNPCM2010-00369 Master Plan Amendment</u> A request to amend the Future Land Use Map of the Avenues Master Plan. The amendment would change the future land use classification of the property from Low-Density Residential to Mixed Use.
- b. <u>PLNPCM2010-00370 Zoning Map Amendment and Zoning Ordinance Text Amendment</u> A request to rezone property from SR-1A Special Development Pattern Residential to RMU-35 Residential Mixed Use in order to expand and operate an existing nonconforming commercial use on the property. The text amendment would modify Chapter 21A.24.190 Table of Permitted and Conditional Uses for Residential Zones to make a restaurant without drive through facilities a permitted use in the RMU-35 zoning district.
 - 3. PLNPCM2010-00300 Sentry Security Systems Text Amendment A request by Michael Pate for Sentry Security Systems to amend Chapter 21A.40.120 of the Salt Lake City Zoning Ordinance. The amendment would add language to regulate the use of electric security fences in Manufacturing and Commercial zones. Changes would be City wide. (Staff contact: Ray Milliner at 801-535-7645 or ray.milliner@slcgov.com)
 - 4. 5500 West Street Amendment A request by Paul Anderson for various approvals which would allow the combination of property on both sides of 5500 West Street between 300 South and 700 South, in order to develop the property for a warehouse use. The subject street is located between the CG General Commercial and M-1 Light Manufacturing zoning districts in Council District 2, represented by Van Turner. (Staff contact: Katia Pace at 801-535-6354 or katia.pace@slcgov.com)
 - a. PLNPCM2009-01389 5500 West Street Closure A request to close 5500 West Street between 300 South to about 490 South.
 - b. PLNPCM2010-00085 Major Street Plan Amendment A request to amend the Major Street Plan and remove 5500 West Street, between 300 South and 700 South, as a collector street from the Major Street Plan map.
 - 5. PLNSUB2010-00182 Crandall Cove Minor Subdivision Ivory Development requests preliminary approval for a subdivision plat to create seven lots; one commercial lot for the existing commercial building at 2855 S Highland Drive and six new residential lots accessed from Crandall Avenue. The subject property is located at approximately 2853-2855 S Highland Drive in an R-1/7,000 zoning district, in Council District 7, by Søren Simonsen. (Staff contact: Casey Stewart at 801-535-6260 represented casev.stewart@slcgov.com.)

The files for the above items are available in the Planning Division offices, room 406 of the City and County Building. Please contact the staff planner for information. Visit the Planning Division's website at www.slcgov.com/CED/planning for copies of the Planning Commission agendas, staff reports, and minutes. Staff Reports will be posted the Friday prior to the meeting and minutes will be posted two days after they are ratified, which usually occurs at the next regularly scheduled meeting of the Planning Commission. Planning Commission meetings may be watched live on SLCTV Channel 17; past meetings are recorded and archived, and may be viewed at <u>www.slctv.com</u>.



Order Confirmation for Ad #0000604366-01

Client

PLANNING DIVISION

Payor Customer

PLANNING DIVISION

Client Phone

801-535-6184

Payor Phone

801-535-6184

Account#

9001394298

Payor Account

9001394298

Address

PO BOX 145480

Payor Address

PO BOX 145480

SALT LAKE CI

SALT LAKE CITY UT 84114-5455 USA

PO BOX 145480

SALT LAKE CITY UT 84114-5455

Fax EMail

everett.joyce@slcgov.com

Ordered By

Acct. Exec

Joyce@sicgov.com

angela

jvaldez

Total Amount

\$661,50

Payment Amt

\$0.00

Tear Sheets

Proofs

<u>Affidavits</u>

Amount Due

\$661.50

0

1

Payment Method

PO Number

SLC PLANNING COM

Confirmation Notes:

Text:

Ad Type

CLS Liner

Ad Size

1.0 X 101 Li

Color <NONE>

....

<u>Product</u>

Placement
General Classified

Salt Lake Tribune:: Scheduled Date(s):

08/02/2010

Product

Placement

Deseret News::

General Classified

Scheduled Date(s):

08/02/2010

Product

<u>Placement</u>

General Classified

General Classified

sitrib.com::

08/02/2010

Dan dans

10

Product

<u>Placement</u>

deseretnews.com::
Scheduled Date(s):

Scheduled Date(s):

08/02/2010

Ad Content Proof Actual Size

SALT LAKE CITY PLANNING COMMISSION HEARING

On Wednesday August 11, 2010at 5,45 P.M, the Salt Lake City Planning Commission will hold a public hearing to take public comment regarding:

1. Hatch Family Chocolates
Development Project — A
request by Steve Hatch
for various approvals
which would allow for the
relocation of Hatch Family
Chocolates to the former 8th Avenue Market,
The property is located
at approximately 376
8th Avenue,

a.PLNPCM2010-00369
Master Plan Amendment
- A request to amend the
Future Land Use Map of
the Avenues Master Plan.
The amendment would
change the future land
use classification of the
property from LowDensity Residential to
Mixed Use.

b.PLNPCM2010-00370
Zonling Map Amendment and Zonling Ordfinance Text Amendment — A request to rezone property from SR-1A Special Development Pattern Reduntial Mixed Use in order to expand and operate an existing nonconforming commercial use on the property. The text amendment would modify Chapter 21A.24.190
Table of Permitted and Conditional Uses for Residential Zones to make a restaurant without drive through facilities a permitted use in the RMU-35 zonling district.

2.PLNPCM2010-00085
Major Street Plan
Amendment — A request
to ament the Major
Street Plan and remove
5500 West Street, between 300 South and
700 South, as a collector
street from the Major
Street Plan map.

The hearing will be held in Room 326 of the Salt Lake City and County Building, 451 South State Street. Salt Lake City Corporation complies with all ADA guidelines. People with disabilities may make requests for reasonable accommodation no later than 48 hours in advance in order to attend this meeting. Accommodations may include alternate formats, interpreters, and other auxiliary aids. This is an accessible facility. For questions, request or additional information, please cantact the Planning Division at 335-7757, TDD 535-6220, For further information regarding this hearing, all ray, milliner@slagov.com 7801-535-7645 or kalte.pace@slagov.com 801-535-6354

PLANNING COMMISSION STAFF REPORT

HATCH FAMILY CHOCOLATES

Zoning Map Amendment, Amendment to The Avenues Future Land Use Map and Zoning Ordinance Amendment Petitions PLNPCM2010-00369 PLNPCM2010-00370 August 11, 2010



Planning Division
Department of Community and
Economic Development

Applicant

Hatch Family Chocolates, Steve Hatch

Staff

Ray Milliner (801) 535-7645 ray.milliner@slcgov.com

Master Plan Designation

Single family Low Density

Council District

Three; Stan Penfold

Review Standards

21A.50.050 Standards for General Amendments

Affected Text Sections

21A..24.190

Notification

- Notice mailed on July 22, 2010
- Published in Deseret News July 30, 2010
- Posted on City & State Websites July 22, 2010

Attachments

- A. Ordinance Amendments.
- B. Proposed Site Plan
- C. RMU-35 Section of Zoning Ordinance
- D. Residential Use Table
- E. Avenues Community Council Letter
- F. Public Comment
- G. Department Comments

REQUEST

On June 8, 2010 Hatch Family Chocolates, represented by Steve Hatch submitted petitions for the following:

- 1) Modify the Avenues Zoning Map to change the zone at 376 East 8th Avenue from SR-1A to RMU-35
- 2) Modify the Future Land Use Map in the Avenues Master Plan from single family residential to Mixed Use.
- 3) Modify Chapter 21A.24.190 Table of Permitted and Conditional Uses by residential districts to allow "restaurants without drive through services" in the Residential Mixed Use (RMU-35) zone.

The stated purpose of the request is to enable a mixed use commercial development in an existing non-conforming market. A summary of the proposed changes is provided below.

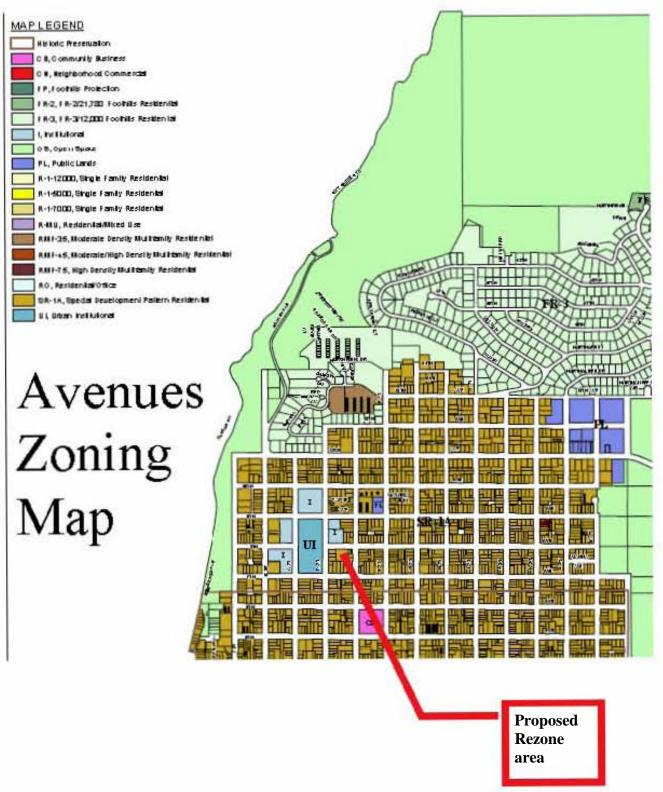
STAFF RECOMMENDATION

Staff recommends that the Planning Commission review the proposed Master Plan Amendment, Zoning Map amendment and Zoning Ordinance amendment, conduct a public hearing and consider forwarding a positive recommendation for each application to the City Council pursuant to the analysis and findings in this staff report.

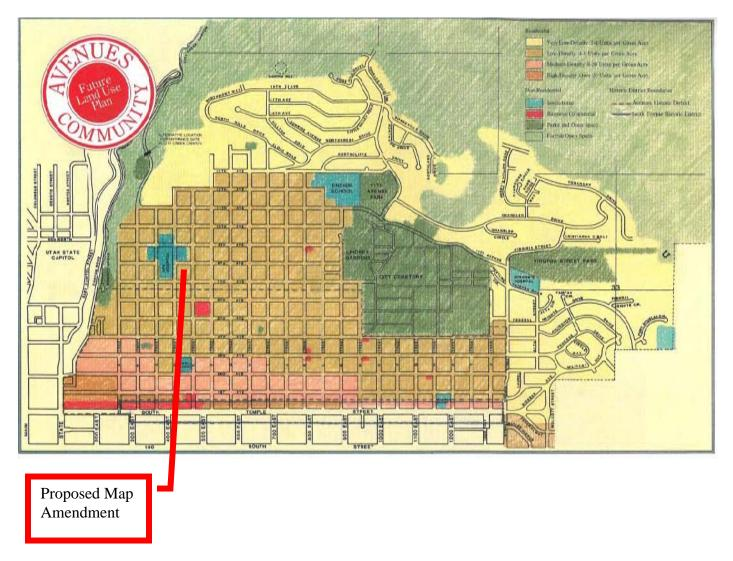
Vicinity Map



Avenues Zoning Map



Avenues Future Land Use Map



Background

The applicant, Hatch Family Chocolates, is the owner of a small hand dipped chocolate shop at the corner of 4th Avenue and E Street. The purpose of the amendments is to enable a mixed use development at 376 East 8th Avenue. The applicant would like to move his chocolate business to that site. This application would:

- Modify the Avenues Zoning Map to change the zone at 376 East 8th Avenue from SR-1A to RMU-35
- Modify the Future Land Use Map in the Avenues Master Plan from single family residential to Commercial/Business.
- Modify Chapter 21A.24.190 Table of Permitted and Conditional Uses by residential districts to allow "restaurants without drive through services" in the Residential Mixed Use (RMU-35) zone.

Standard "1" of Section 21A.50.050 of the Zoning Ordinance requires the Planning Commission and City Council to consider whether a zoning map amendment is consistent with the purposes, goals, objectives and policies of the various City planning documents. In this case, the Future Land Use Map of the Avenues Master

Plan is not. Therefore, the City Council and Planning Commission are being asked to determine whether or not a policy change from low density residential to commercial/business on the site is appropriate. If it is decided in the affirmative, then positive motions for the master plan amendment and zoning map amendment should follow.

The property at 376 8th Avenue is commonly referred to as the 8th Street Market. The existing building was permitted as a "store and parking lot" in 1964, and is considered a legal nonconforming use in the SR-1A zone. The lot is approximately 26,734 square feet in size, with 41 existing parking stalls and an approximately 11,000 square foot commercial building.

The applicant would like to expand the existing building to accommodate 3 commercial units (one for his hand dipped chocolate business), and an office use. The expansion would consist of a 1,000 square foot two story addition in the rear of the building, an elevator and extensive renovations to the existing building.

The property is located in a residential area, surrounded on three sides by single family residential homes, with a large medical office to the north. LDS Hospital is located a half block to the west. Primary access to the property is from 8th Avenue to the north, and a small driveway on the west from C Street.

Proposal

The applicant is proposing a multi unit mixed use development, with primary access from 8th Avenue. The facility would be a 2-story building approximately 23 feet in height, with parking around the perimeter. The first floor would house 3 commercial units, one for the applicant's chocolate business, and the other two to be determined. The second floor would have a small office for the chocolate business and a residential unit. Because the building is a legal nonconforming use, the applicant is able to move his business to the site with or without this approval. Nonetheless, he would not be able to build the proposed addition as it would constitute an expansion of a nonconforming use.

Staff has conducted a preliminary zoning review of the property, and made the following findings. If the City Council and Planning Commission make findings for approval of these applications, the mixed use will be processed as a permitted use. No further board or commission action will be necessary. A final review for zoning ordinance compliance will occur at the time of building permit application.

	SR-3, SR-1A	RMU-35 Zoning	Proposed
	Ordinance	Ordinance Requirement	
	Requirement		
Lot Area	Commercial not	No Minimum	26,734 Square feet
	allowed,		
	5,000 square feet per		
	dwelling unit.		
Lot Width	Minimum 50 feet of	Minimum 50 feet of	160 feet
	frontage	frontage	
Building	Maximum 20 feet for a	Maximum 35 feet to ridge	Approximately 23 feet,
Height	flat roof measured	line measured from	·
	from established grade	established grade	

Yard Requirements	Front = 20 feet or street average Side = 10' and 4' Rear = 25% of lot depth not to exceed 30'	Front yard: No setback is required. Side yard: No setback is required. Rear yard: Twenty five percent (25%) of lot depth but need not exceed thirty feet (30').	Front = 0' feet Side = 6' Rear = 22'
Building Coverage	40% of lot area	N/A	30 % approximately
Parking	2 spaces per unit.	2 spaces per 1,000 square feet of leasable area.	41 parking stalls

The applicant met with staff to determine which zoning designation would be the most appropriate for the site. The Community Business (CB) and Community Shopping (CS) zones were eliminated due to the high impact uses that are allowed in each. The Neighborhood Commercial (CN) zone was eliminated because the maximum lot size for that zone is 16,000 square feet (this property is 26,734 square feet). The Residential Business (RB) was eliminated because it did not allow enough flexibility. It was determined that the RMU-35 would have the fewest impacts on adjacent property owners while still enabling the uses that the applicant is proposing (assuming the proposed amendment to allow a restaurant without a drive through is approved).

Public Participation

Avenues Community Council

This project was presented to the Avenues Community Council on July 7, 2010. The project was reviewed and a motion to forward a positive recommendation to the planning Commission was made. The motion passed unanimously (letter from Community Council Chair attached as exhibit E).

Public Comments

Staff has received a telephone call regarding the project, and some written comment. All comment at the time of this writing has been in favor of the project (written comment attached as exhibit F).

Analysis

The applicant has submitted this application with the intent of building a mixed use development at 376 North 8th Avenue. The amendments to the zoning map and Avenues Master Plan will be confined to the site, with no application to other property in the City. The proposed amendment to the table of permitted and conditional uses in the residential zones will have a wider impact as the proposal to allow restaurants without a drive through will apply throughout the City. Currently restaurants are a permitted use in the RMU zone, but not allowed in the RMU-35 or RMU-45 zones.

STANDARDS FOR GENERAL AMENDMENTS

Avenues Master Plan Amendment

The Future Land Use Map in the Avenues Master Plan defines the property as low density residential 4-8 units per acre. The proposal would change that designation to commercial/business.

Concurrent to this proposal, the Planning Division is conducting a comprehensive survey of small businesses operating in the residential neighborhoods of the City. The purpose is to preserve and enhance sustainability in our neighborhoods. This effort builds upon past efforts to allow and encourage commercial land uses that provide important community gathering spaces, necessary services, employment and an enhanced tax base for the City.

The 8^{th} Avenue Market is featured as non-conforming in the study, and contemplated for a rezone and master plan amendment.

The Land Use section of the Avenues Master Plan states the following:

"Additional retail services may eventually be needed in the Avenues. However, locational decisions for changing zoning to accommodate a new retail service should not be made until Avenues residents express the need for additional retail shopping. At that point, the following criteria should be considered in evaluating possible locations."

Criteria 1: The need of the proposed business must be documented through obvious community support.

Analysis: The proposed project has been reviewed by the Greater Avenues Community Council, who voted unanimously to support the proposed application (see attachment E). Staff has received letters of support for the project (attachment F). No negative feedback has been received at this time.

Criteria 2: Property owners must show the need for the business with regard to a city-wide perspective.

Analysis: The applicant has established the need for the chocolate business by virtue of his success in the Avenues. The Hatch Family Chocolates business has operated successfully for a number of years at its current location at the corner of 4th Avenue and E Street. This point is further demonstrated by the fact that the operation has outgrown its current location and is in need of a larger space.

Policy makers have consistently emphasized the need to foster and grow local business and industry within the City. These businesses promote sustainability through the use of local products and foods, and by providing residents with a walkable alternative to driving outside of their neighborhoods. They promote economic growth by providing jobs, increased tax base and fuel to our economy.

Criteria 3: The property must be located on a street that can handle the additional traffic.

Analysis: This use has vehicle access routes similar to those used by vehicles going to and from the hospital. As a result, the impact of vehicle traffic to and from the site will be less than were the use proposed in a more quiet area of the Avenues.

Criteria 4: The site must be large enough to provide adequate open space and parking without overcrowding the lot.

Analysis: The impacts of the mixed use on adjacent property owners will be mitigated by the fact that the site has sufficient onsite parking and adequate access. As a result, patrons, delivery trucks and other vehicular impacts will be staged on site, rather than from the street. All potential uses on the site will be reviewed by staff for compliance with applicable parking regulations prior to the issue of a building permit or business license.

Criteria 5: Business projects must be of a scale and density that will not negatively impact neighboring residential properties.

Criteria 6: The proposal should not involve the demolition of residential structures.

Analysis: No buildings are proposed to be demolished as part of this application.

Criteria 7: The proposal must be accompanied by a market analysis indicating a need and market area.

Analysis: The applicant has established the need for the chocolate business by virtue of his success in the Avenues. The Hatch Family Chocolates business has operated successfully for a number of years at its current location at the corner of 4th Avenue and E Street. This point is further demonstrated by the fact that the operation has outgrown its current location and is in need of a larger space. As a result, staff finds that the need for a market analysis is not necessary.

Findings

Although there are no specific standards in the Salt Lake City Zoning Ordinance for Master Plan Amendments, State Law, Section 10-9a-204, Notice of Public Hearings and Public Meetings to Consider General Plan or Modifications, outlines the criteria for amending a master plan relating to noticing requirements. A newspaper notice for the master plan amendment was published on July 30, 2010.

Further, staff finds that the proposed business, Zoning Map Amendment and Ordinance amendment are consistent with the criteria established in the Avenues Master Plan for a zoning change and therefore, staff finds that the proposed Amendment to the Avenues Future Land Use Map is appropriate and in the capitol city's best interests.

Zoning Map Amendment

As stated, the property is zoned SR-1A. Commercial and mixed uses are not allowed in that zone. The property has been a legal non-conforming use on the site since 1995, when it was rezoned from R-2 to SR-1A. The proposed zoning map amendment would make the proposed retail use a legal conforming use in the RMU-35 zone.

Section 21A.50.050B states: In making a decision to amend the zoning map, the city council should consider the following.

Standard 1: Whether a proposed map amendment is consistent with the purposes, goals, objectives, and policies of the city as stated through its various adopted planning documents;

Analysis: Currently the proposal is not consistent with the Avenues Master Plan designation for the site. The applicant is requesting that the Planning Commission and City Council amend that document concurrently with the proposed text amendment and zoning map requests.

This proposal mirrors a separate small business initiative directed by Mayor Becker wherein staff is conducting a survey of small businesses operating in the residential neighborhoods of the City. The purpose is to preserve and enhance sustainability in our neighborhoods by encouraging commercial land uses that provide important community gathering spaces, necessary services, employment and an enhanced tax base for the City. Upon completion of the survey, zoning map and master plan amendments will be proposed and brought before the Commission and Council. Were this application not received, the subject property would have been a candidate for a master plan amendment and rezone as part of the larger small business initiative.

Finding: Staff finds that if the Planning Commission finds that the proposed amendment to the Avenues Master Plan is appropriate, then the proposed zoning map amendment meets this standard. Staff further finds that the proposed zoning map amendment coincides with current City efforts to amend and update all related City master plans and planning documents to recognize existing nonconforming commercial uses in neighborhoods and make them legal conforming uses.

Standard 2: Whether a proposed map amendment furthers the specific purpose statements of the zoning ordinance

Analysis: The purpose statement for the RMU-35 zone states:

"The purpose of the R-MU-35 residential/mixed use district is to implement the objectives of the applicable master plan through district regulations that reinforce the residential character of the area and encourage the development of areas as low/medium density residential urban neighborhoods containing supportive retail, service commercial, and small scale office uses."

The proposed development will achieve the purpose of this statement as it will create a new development on a property that has historically been a commercial use, and will provide walkable commercial uses that support the overall urban residential atmosphere of the immediate Avenues neighborhoods.

Finding: Staff finds that the proposed map amendment is consistent with the purpose of the RMU-35 zone, as it will create a use that provides supportive retail and service commercial to the neighborhood that would not otherwise be available, thereby enhancing the sustainability of the Avenues as a whole.

Standard 3: The extent to which a proposed map amendment will affect adjacent properties;

Analysis: The property is boarded on three sides by single family residences. In general, parking and traffic generated by commercial uses in residential neighborhoods create significant impacts that are difficult to mitigate (cars parked up and down the street, congestion on narrow residential streets, deliveries to and from the site etc.). This use has a large parking lot, and vehicle access routes similar to those used by vehicles going to and from the hospital. The impacts of the mixed use on adjacent property owners will be mitigated by the fact that the site has sufficient onsite parking and adequate access. As a result, patrons, delivery trucks and other vehicular impacts will be staged on site, rather than from the street. Further, the uses and purposes of the RMU-35 zone will reduce potential impacts as they are designed to promote a mix of residential and low impact commercial.

Finding: Staff finds that the existence of a larger parking lot and good traffic access will reduce the impacts of the proposed zoning designation on the surrounding neighborhood residential.

Standard 4: Whether a proposed map amendment is consistent with the purposes and provisions of any applicable overlay zoning districts which may impose additional standards.

Analysis: There are no overlay zones on the property

Finding: This standard is not applicable.

Standard 5: The adequacy of public facilities and services intended to serve the subject property, including, but not limited to, roadways, parks and recreational facilities, police and fire protection, schools, storm water drainage systems, water supplies, and wastewater and refuse collection.

Analysis: This application has been reviewed by all applicable City Divisions. Comments from each indicate that they have no objection to the proposed zoning map amendment. There are issues that the applicant will need to address prior to the issue of a building permit, relating to the upgrade of existing service lines and infrastructure on site. All necessary fire, police and emergency services are within a reasonable distance.

Finding: Staff finds that the proposed amendment will have all necessary utility and public services necessary to accommodate the site.

Zoning Ordinance Text Amendment

A decision to amend the text of the Zoning Ordinance or the Zoning Map by general amendment is a matter committed to the legislative discretion of the City Council and is not controlled by any one standard. However, in making its decision concerning a proposed amendment, the City Council should consider the following factors:

Section 21A.50.050: of the zoning ordinance states that a decision to amend the text of this title or the zoning map by general amendment is a matter committed to the legislative discretion of the city council and is not controlled by any one standard. In making its decision concerning a proposed text amendment, the city council should consider the following factors:

Standard 1: Whether a proposed text amendment is consistent with the purposes, goals, objectives, and policies of the city as stated through its various adopted planning documents.

Analysis: Currently the proposal to allow restaurants in the RMU-35 zone is not consistent with the Avenues Master Plan designation for the site. The applicant is requesting that the Planning Commission and City Council amend that document concurrently with the proposed text amendment and zoning map requests.

The allowance of this use in the RMU-35 zone would have an impact greater than just that on the site, as it would be allowed throughout the City (currently there are no RMU-35 zoned areas). Nonetheless, the use coincides with current planning practices of making various types of uses available to the public in a more residential setting. Generally commercial units in mixed use developments are small (the unit in

the current proposal is 1,700 square feet), meaning the impact of the restaurant use would be diminished. The prohibition of the drive through further enhances the residential nature of the area.

Finding: Staff finds that the proposed zoning ordinance amendment meets this standard as a restaurant use is consistent with the purposes, objectives and goals of its planning documents.

Standard 2: Whether a proposed text amendment furthers the specific purpose statements of the zoning ordinance.

Analysis: The purpose statement for the RMU-35 zone states:

"The purpose of the R-MU-35 residential/mixed use district is to implement the objectives of the applicable master plan through district regulations that reinforce the residential character of the area and encourage the development of areas as low/medium density residential urban neighborhoods containing supportive retail, service commercial, and small scale office uses."

The proposed ordinance amendment will allow for an additional use that will support the local neighborhood and other uses. In the case of the 8th Avenue project, a restaurant on site will provide an alternative for people visiting the hospital, as well as for local residents. In other RMU-35 zones, it will also provide residents with alternatives to driving for daily needs.

Finding: Staff finds that the proposed ordinance amendment is consistent with the purpose of the RMU-35 zone, as it will create a use that provides supportive retail and service commercial to the neighborhood that would not otherwise be available, thereby enhancing the sustainability of the Avenues as a whole.

Standard 3: Whether a proposed text amendment is consistent with the purposes and provisions of any applicable overlay zoning districts which may impose additional standards; and

Analysis: There are no overlay zones on the property

Finding: This standard is not applicable.

Standard 4: The extent to which a proposed text amendment implements best current, professional practices of urban planning and design.

Analysis: The proposed zoning ordinance amendment recognizes the changing philosophy among community leaders that it is important to make a variety of commercial uses available to the public within easy walking distance of their homes. Throughout the past few years, general attitudes toward walkability and the need to eliminate the number of vehicle trips a family takes, have evolved into a recognition that commercial uses among residential neighborhoods is a benefit and not a nuisance. This request mirrors that trend.

Finding: Staff finds that the proposed zoning map amendment implements the best current practices in urban planning and design.

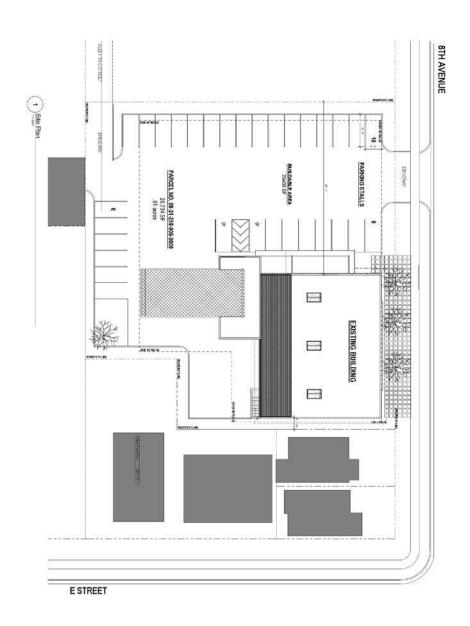
21A.24.190: TABLE OF PERMITTED AND CONDITIONAL USES FOR RESIDENTIAL DISTRICTS:

Legend: C = Conditio	nal P = Permitted
----------------------	-------------------

		I	Permi	tted A	And C	ondi	tion	al Us	ses,	Ву	Distr	ict R	eside	ential	Dist	tricts	3		
Use	FR -1/ 43, 56 0	FR -2/ 21, 78 0	FR -3/ 12, 00 0	R- 1/ 12, 00	R- 1/ 7, 00	R- 1/ 5, 00	S R - 1	S R - 2	S R - 3	R - 2	R M F- 30	R M F- 35	R M F- 45	R M F- 75	R B	R - M U - 3 5	R - M U - 4 5	R - M U	R
Rest aura nt s with out drive throu gh servi ces																<u>P</u>			


Attachment B

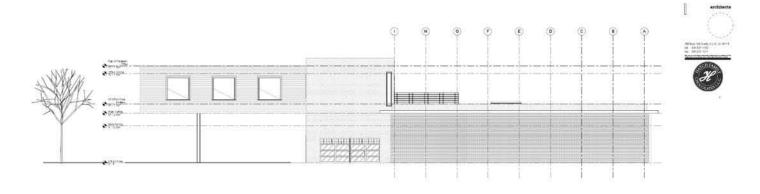
Hatch Family Chocolates Site Plan Elevations



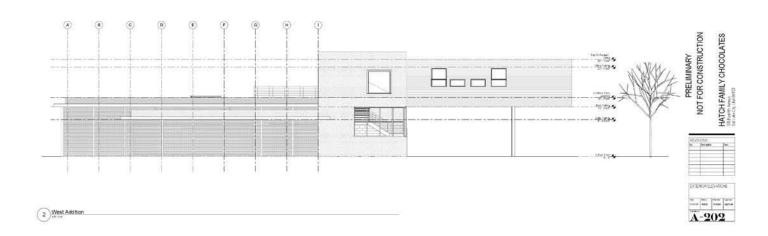


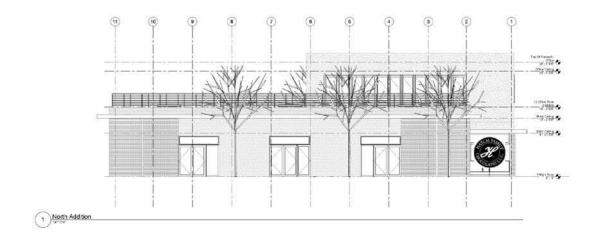


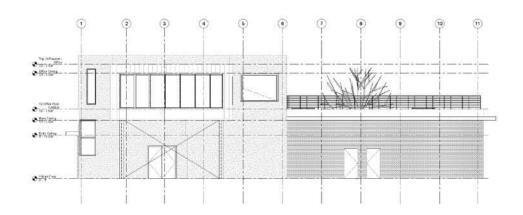




1 East Addition







Courte Autobien

21A.24.164: R-MU-35 RESIDENTIAL/MIXED USE DISTRICT:

- A. Purpose Statement: The purpose of the R-MU-35 residential/mixed use district is to implement the objectives of the applicable master plan through district regulations that reinforce the residential character of the area and encourage the development of areas as low/medium density residential urban neighborhoods containing supportive retail, service commercial, and small scale office uses.
- B. Uses: Uses in the R-MU-35 residential/mixed use district, as specified in section <u>21A.24.190</u>, "Table Of Permitted And Conditional Uses For Residential Districts", of this chapter are permitted subject to the general provisions set forth in section <u>21A.24.010</u> of this chapter and this section.
- C. Minimum Lot Area And Lot Width: The minimum lot areas and lot widths required in this district are as follows:

Land Use	Minimum Lot Area	Minimum Lot Width
Multi-family dwellings (3 to 11)	9,000 square feet ¹	80 feet
Multi-family dwellings (12 or more)	26,000 square feet ¹	80 feet
Municipal service uses, including city utility uses and police and fire stations	No minimum	No minimum
Natural open space and conservation areas, public and private	No minimum	No minimum
Nonresidential uses	No minimum	No minimum
Places of worship less than 4 acres in size	12,000 square feet	140 feet
Public pedestrian pathways, trails and greenways	No minimum	No minimum
Public/private utility transmission wires, lines, pipes and poles	No minimum	No minimum
Single-family attached dwellings (3 or more)	3,000 square feet per unit	Interior: 22 feet Corner: 32 feet
Single-family detached dwellings	5,000 square feet	50 feet

Twin home dwellings	4,000 square feet per unit	25 feet
Two-family dwellings	8,000 square feet	50 feet
Utility substations and buildings	5,000 square feet	50 feet
Other permitted or conditional uses as listed in section 21A.24.190 of this chapter	5,000 square feet	50 feet

Qualifying provisions:

1.9,000 square feet for 3 units, plus 2,000 square feet for each additional dwelling unit up to and including 11 dwelling units. 26,000 square feet for 12 units, plus 1,000 square feet for each additional dwelling unit up to 1 acre. For developments greater than 1 acre, 1,500 square feet for each dwelling unit is required.

A modification to the density regulations in this subsection may be granted as a conditional use, subject to conformance with the standards and procedures of chapter 21A.54, "Conditional Uses", of this title and supported by the applicable master plan. Such conditional uses shall also be subject to design review.

D. Minimum Yard Requirements:

- 1. Single-Family Detached Dwellings:
- a. Front yard: Fifteen feet (15').
- b. Corner side yard: Ten feet (10').
- c. Interior side yard:
- (1) Corner lots: Four feet (4').
- (2) Interior lots: Four feet (4') on one side and ten feet (10') on the other.
- d. Rear yard: Twenty five percent (25%) of the lot depth, but need not be more than twenty feet (20').
- 2. Single-Family Attached, Two-Family And Twin Home Dwellings:
- a. Front yard: Minimum five feet (5'). Maximum fifteen feet (15').
- b. Corner side yard: Minimum five feet (5'). Maximum fifteen feet (15').
- c. Interior side yard:
- (1) Single-family attached: No yard is required, however if one is provided it shall not be less than four feet (4').
- (2) Two-family:
 - (A) Interior lot: Four feet (4') on one side and ten feet (10') on the other.
 - (B) Corner lot: Four feet (4').
- (3) Twin home: No yard is required along one side lot line. A ten foot (10') yard is required on the other.

- d.Rear yard: Twenty five percent (25%) of lot depth or twenty five feet (25'), whichever is less.
- 3. Multi-Family Dwellings And Any Other Residential Uses:
- a. Front yard: No setback is required. Maximum fifteen feet (15').
- b. Corner side yard: No setback is required. Maximum fifteen feet (15').
- c. Interior side yard: No setback is required.
- d. Rear yard: Twenty five percent (25%) of lot depth, but need not exceed thirty feet (30').
- 4. Nonresidential Development:
- a. Front yard: No setback is required. Maximum fifteen feet (15').
- b. Corner side yard: No setback is required. Maximum fifteen feet (15').
- c. Interior side yard: No setback is required.
- d. Rear yard: Twenty five percent (25%) of lot depth, but need not exceed thirty feet (30').
 - 5. Legal Lots: Lots legally existing on the effective date hereof, April 12, 1995, shall be considered legal conforming lots.
 - 6. Landscaping: For multiple-unit residential uses, nonresidential and mixed uses, no yards or landscaped setbacks are required; however any setback provided, up to fifteen feet (15'), shall be landscaped. If parking is located in the front or corner side yard of the building, then a fifteen foot (15') landscaped setback is required.
 - 7. Required Yards For Legally Existing Buildings: For buildings legally existing on the effective date hereof, required yards shall be no greater than the established setback line.
- E. Maximum Building Height: The maximum building height shall not exceed thirty five feet (35'), except that nonresidential buildings and uses shall be limited by subsections E1 and E2 of this section. Buildings taller than thirty five feet (35'), up to a maximum of forty five feet (45'), may be authorized as conditional uses, subject to the requirements of chapter 21A.54, "Conditional Uses", of this title; and provided, that the proposed conditional use is supported by the applicable master plan.
 - 1. Maximum height for nonresidential buildings: Twenty feet (20').
 - 2. Maximum floor area coverage of nonresidential uses in mixed use buildings of residential and nonresidential uses: One floor.
- F. Minimum Open Space: For residential uses and mixed uses containing residential uses, not less than twenty percent (20%) of the lot area shall be maintained as open space. This open space may take the form of landscaped yards or plazas, balconies and courtyards, subject to site plan review approval.
- G. Landscape Yards: All front and corner side yards provided, up to fifteen feet (15') in depth, shall be maintained as a landscape yard in conformance with chapter 21A.48, "Landscaping And Buffers", of this title.
- H. Landscape Buffers: Where a lot in the R-MU-35 district abuts a lot in a single-family or two-family residential district, landscape buffers shall be provided as required in chapter 21A.48, "Landscaping And Buffers", of this title. (Ord. 61-09 §§ 9, 29, 2009: Ord. 71-04 § 1 (Exh. A), 2004)

Residential Use Table

21A.24.190: TABLE OF PERMITTED AND CONDITIONAL USES FOR RESIDENTIAL DISTRICTS:

Legend:	C =	Conditional	P =	Permitted

		Pe	rmitte	ed An	d Co	nditi	ona	l Us	es,	Ву	Distr	ict R	esid	entia	l Di	stric	ts		
Use	FR -1/ 43, 56 0	FR -2/ 21, 78 0	FR -3/ 12, 00 0	R- 1/ 12, 00	R- 1/ 7, 00 0	R- 1/ 5, 00	S R -1	S R -2	S R -3	R - 2	R M F- 30	R M F- 35	R M F- 45	R M F- 75	R B	R - M U - 3 5	R - M U - 4 5	R - M U	R O
Residenti al:																			
Accessory guest and servants' quarters																			
Accessory uses on accessory lots																			
Assisted living facility, large												С	Р	Р		С	Р	Р	Р
Assisted living facility, small				С	С	С	С			С	С	Р	Р	Р	Р	Р	Р	Р	Р
Dormitorie s, fraternities , sororities (see section 21A.36.15																			

O of this title)																		
Group home, large (see section 21A.36.07 0 of this title)										С	С	С	С	С	С	С	С	С
Group home, small (see section 21A.36.07 0 of this title)	Р	Р	Р	Р	P	Р	P	Р	Р	Р	P	P	P	P	P	P	Р	Р
Manufactu red home	Р	Р	Р	Р	Р	Р	Р	Р	Р	Р	Р	Р	Р	Р	Р	Р	Р	
Mixed use developm ents, including residential and other uses allowed in the zoning district														P 1	P	P	Р	Р
Multiple- family dwellings										Р	Р	Р	Р	Р	Р	Р	Р	Р
Nursing care facility (see section 21A.36.06 0 of this title)												P	P			P	Р	
Resident healthcare										Р	Р	Р	Р	Р	Р	Р	Р	Р

facility (see section 21A.36.04 0 of this title)																		
Residenti al substance abuse treatment home, large																		
Residenti al substance abuse treatment home, small													Р		Р	Р	Р	Р
Rooming (boarding) house												С	С	С	С	С	С	С
Single- family attached dwellings								Р		Р	Р	Р	Р		Р	Р	Р	Р
Single- family detached dwellings	Р	Р	Р	Р	Р	P	Р	Р	Р	Р	Р	Р	Р	Р	Р	Р	Р	Р
Transition al treatment home, large (see section 21A.36.09 0 of this title)												С	С			С	С	С
Transition al											С	С	С		С	С	С	С

treatment home, small (see section 21A.36.09 0 of this title)															
Transition al victim home, large (see section 21A.36.08 0 of this title)									С	С			С	С	С
Transition al victim home, small (see section 21A.36.08 0 of this title)								С	С	P		С	С	Р	Р
Twin home dwellings				Р	Р	Р	Р	Р				Р	Р	Р	Р
Two- family dwellings				Р	Р	P 2	Р	Р			Р	Р	Р	Р	Р
Office and related uses:															
Financial institution s with drive-through facilities															
Financial institution s without drive-												Р	Р	P 3	P 6

through facilities																			
Medical and dental clinics and offices													С	С	С	С	С	C 3	C 6
Municipal service uses, including city utility uses and police and fire stations	С	С	С	С	С	С	С	С	С	С	С	С	С	С	С	С	С	С	С
Offices, excluding medical and dental clinics and offices													С	С	C ₄	С	С	C 3	C 6
Recreatio n, cultural and entertain ment:																			
Art galleries															Р	Р	Р	P 3	Р
Art studio															Р	Р	Р	Р	Р
Communit y and recreation centers, public and private on lots less than 4 acres in size																			Р

Communit y gardens as defined in chapter 21A.62 of this title and as regulated by subsection 21A.24.01 QQ of this chapter	С	С	С	С	С	С	С	С	С	P	P	P	P	P	P	P	P	Р
Dance studio														Р	Р	Р	P 3	
Live performan ce theaters														С	С	С	С	С
Movie theaters														С	С	С	С	С
Natural open space and conservati on areas on lots less than 4 acres in size	P	P	Р	P	P	P	P	Р	Р	Р	P	P	P	P	P	Р	Р	Р
Parks and playgroun ds, public and private, less than 4 acres in size	Р	Р	Р	Р	Р	Р	P	Р	Р	Р	P	Р	Р	Р	P	Р	Р	Р
Pedestria n	Р	Р	Р	Р	Р	Р	Р	Р	Р	Р	Р	Р	Р	Р	Р	Р	Р	Р

pathways, trails and greenway s												
Private clubs/tave rn/ lounge/br ewpub; 2,500 square feet or less in floor area											C ₈	
Retail sales and service:												
Gas station (may include accessory convenien ce retail and/or minor repairs) as defined in chapter 21A.62 of this title								С	С	С	С	
Health and fitness facility								С	С	С	С	
Liquor store												
Restauran ts, without drive- through											P 3	

facilities																		
Retail goods establish ments														P 4	Р	Р	P 3	
Retail service establish ments														P 4	Р	Р	P 3	
Institution al:																		
Adult daycare center															Р	Р	Р	Р
Child daycare center													Р	Р	Р	Р	Р	Р
Governme ntal uses and facilities														С	С	С	С	P 6
Library	С	С	С	С	С	С	С	С	С	С	С	С	С	С	С	С	С	С
Museum														Р	С	С	Р	
Music conservat ory														Р	С	С	Р	
Nursing care facility (see section 21A.36.06 0 of this title)												P	Р			P	Р	
Places of worship on lots	С	С	С	С	С	С	С	С	С	С	С	С	С	С	С	С	С	С

less than 4 acres in size																		
Schools, profession al and vocational														P 4	С	С	P 3	P 6
Seminarie s and religious institutes				С	С	С	С	С	С	С	С	С	С	С	С	С	С	С
Commerci al:																		
Laborator y, medical, dental, optical																	P 3	
Plant and garden shop, with outdoor retail sales area																		
Miscellan eous:																		
Accessory uses, except those that are otherwise specificall y regulated in this chapter, or elsewhere in this title	P	P	P	P	P	P	P	P	P	P	P	P	P	P	Р	Р	P	P

Bed and breakfast														Р	Р	Р	Р	Р
Bed and breakfast inn														Р		Р	Р	Р
Bed and breakfast manor																	Р	
Crematori um															С	С	С	
Funeral home															С	С	С	
House museum in landmark sites (see subsection 21A.24.01 OT of this chapter)	С	С	С	С	С	С	С	С	С	С	С	С	С	С	С	С	С	С
Offices and reception centers in landmark sites (see subsection 21A.24.01 OT of this chapter)	С	С	С	С	С	С	С	С	С	С	С	С	С	С	С	С	С	C 6
Park and ride parking, shared with church parking lot																		

on arterial street																		
Parking, off site facilities (accessor y to permitted uses)																		
Parking, off site (to support nonconfor ming uses in a residential zone or uses in the CN or CB zones)														С	С	С	С	С
Public/priv ate utility buildings and structures	P ⁵	P 5	P 5	P 5	P ⁵	P ⁵	P ⁵	P ⁵	P 5	P 5	P 5	P 5	P 5, 7					
Public/priv ate utility transmissi on wires, lines, pipes and poles ⁵	Р	Р	Р	Р	Р	P	P	P	Р	Р	Р	P	P	Р	P	P	P	Р
Reuse of church and school buildings																		
Veterinary offices																	P 3	P 6

Wireless telecomm unications facilities (see table 21A.40.09 0E of this title)							
--	--	--	--	--	--	--	--

Qualifying provisions:

- 1.A single apartment unit may be located above first floor retail/office.
- 2. Provided that no more than 2 two-family buildings are located adjacent to one another and no more than 3 such dwellings are located along the same block face (within subdivisions approved after April 12, 1995).
- 3. Subject to conformance with the provisions of subsection <u>21A.24.170</u>E of this chapter.
- 4.Construction for a nonresidential use shall be subject to all provisions of subsections <u>21A.24.160</u>I and J of this chapter.
- 5.See subsection <u>21A.02.050</u>B of this title for utility regulations.
- 6.Building additions on lots less than 20,000 square feet for office uses may not exceed 50 percent of the building's footprint. Building additions greater than 50 percent of the building's footprint or new office building construction are subject to the conditional use process.
- 7. Subject to conformance to the provisions in section 21A.02.050 of this title.
- 8.A conditional use permit for a class B or C private club or association shall be subject to the following qualifying provisions. For the purpose of these provisions a class B or C private club or association shall have the meaning set forth in <u>title 5</u>, <u>chapter 5.50</u> of this code, as amended.
- a.In approving a conditional use permit for a class B or C private club or association the planning commission shall:
- (1) Require that a security and operations plan be prepared and filed with the city which shall include:
- (A)A complaint-response community relations program;
- (B)Having a representative of the private club or association meet with neighbors upon request to attempt to resolve any neighborhood complaints regarding the operations on the premises;
- (C)Design and construction requirements to ensure that any sound level originating within the premises, measured within 15 feet from an exterior wall or door thereof, does not exceed the maximum permissible sound level set forth for residential use districts in section <u>9.28.060</u> of this code;
- (D)Allowing live entertainment only within an enclosed building subject to the foregoing sound limit;
- (E)Prohibiting electronically amplified sound in any exterior portion of the premises;
- (F)Designating a location for smoking tobacco outdoors in conformance with state law;
- (G)Having trash strewn on the premises, including any smoking and parking lot areas, be collected and deposited in a trash receptacle by 6:00 A.M. the following day; and
- (H)Having portable trash receptacles on the premises emptied daily and automated receptacles emptied at least weekly. Automated receptacles shall be located only within a city approved trash storage area;

- (2)Review the site plan and floor plan proposed for the premises, and as result of such review may require design features intended to reduce alcohol related problems such as consumption by minors, driving under the influence, and public drunkenness;
- (3)Require buffering where a private club or association abuts a residential building or area, including landscaping or walls along any property line or within any required yard area on the lot where the premises are located;
- (4)Require that landscaping be located, and be of a type, that cannot be used as a hiding place; and (5)Require that the exterior of the premises be maintained free of graffiti at all times, including the main building, any accessory building or structure, and all signs.

b.If necessary to meet the standards for approval of a conditional use permit set forth in section 21A.54.080 of this title, the following conditions may be imposed:

(1)Require parking area lighting to produce a minimum foot-candle that provides safe lighting for pedestrians but does not intrude on residents' enjoyment of their homes; and (2)Consider the proposed location of an outdoor smoking area in the security and operations plan and the potential effect on neighboring residences, businesses and buildings and designating a new area if the area designated in the security and operations plan appears to adversely affect neighboring residences, businesses and buildings.

(Ord. 19-10 § 5, 2010: Ord. 12-09 § 1 (Exh. A), 2009: Ord. 61-08 § 4 (Exh. C), 2008: Ord. 60-08 § 9 (Exh. C), 2008: Ord. 21-08 § 2 (Exh. A), 2008: Ord. 2-08 § 1, 2008: Ord. 13-06 § 4 (Exh. C), 2006: Ord. 54-05 § 1 (Exh. A), 2005: Ord. 11-05, 2005: Ord. 71-04 § 3 (Exh. C), 2004: Ord. 13-04 § 5, 2004: Ord. 5-02 § 2, 2002: Ord. 19-01 § 6, 2001: Ord. 35-99 § 20, 1999: Ord. 30-98 § 2, 1998: Ord. 19-98 § 1, 1998: amended during 5/96 supplement: Ord. 88-95 § 1 (Exh. A), 1995: Ord. 84-95 § 1 (Exh. A), 1995: Ord. 26-95 § 2(12-18), 1995)

Avenues Community Council Letter

Salt Lake Planning Commission Ms. Babs Delay, Chair c/o Ray Milliner, Principal Planner by email

Re: PLNPCM2010-00369.

20 July, 2010

Madame Chairman and Members of the Commission,

It is my pleasure to inform you that the Greater Avenues Community Council has reviewed the proposal by Mr. Steve Hatch, et al., for development and rezoning of the former 8th Avenue Meat and Grocery (376 East 8th Avenue), and the required surgical amendment of the Avenues Master Plan. Mr. Hatch and his architectural team presented to the GACC at its regular July meeting. Many community members spoke in favor of the applicant's project, and his good standing within the community. There were no substantive objections to the project as presented. Questions were asked and answered concerning adequacy of parking, construction impact and staging, and the noise of the air conditioning. It was noted that adjoining neighbors were not present and would be noticed by routine City procedure.

After all questions and comments a motion was passed without dissent to forward a favorable recommendation to the Planning Commission on the project and zoning change as presented. We would hope that the project would be presented again if substantial changes are made to what was presented.

Thank you for your consideration.

Respectfully submitted,

Jim Jenkin Chair Greater Avenues Community Council gaccchair@slc-avenues.org

Attachment F
Public Comment

July 29, 2010

Salt Lake City Planning Commission:

We are unable to attend the August 11 Commission meeting, but should like to voice our support for the application of Steve Hatch and Katie Masterson for a "mixed-use residential" (RMU) zoning permit for the property at 376 Eighth Avenue.

We have lived in the Avenues at two different locations since 1971 (39 years) and have always been impressed with the community aspects of the area. But a community is not simply a neighborhood: a community comprises both residences and businesses, preferably family-owned, that provide a variety of goods and services-and much more. Businesses like the former 8th Avenue Market & Grocery and the current Hatch Family Chocolates not only offer products, but also constitute "mini-community centers" where residents frequently gather and patrons are greeted and treated as friends old and new.

The multiuse proposal for the Eighth Avenue property will substantially enhance the reality of living in a truly functional community where desired goods and services are readily available, where friendships are formed outside one's immediate neighborhood and where tradition and personal relationships are part of the fabric of everyday life.

We respectfully endorse the RMU permit proposal without qualification; indeed, we do so with unbridled enthusiasm.

Thank you for your consideration.

Gail B. Gerlach Dail B. Gerlack

950 North Bonneville

801-531-9116

Dear Sir

I heartily support any necessary change in zoning to make the Hatchs' plans a reality. We long time Avenues residents (my husband and I have lived in the district for 40 years) have felt a loss of community with the closing of the Spencer family market that was so long a meeting place for us and we are delighted that people like Hatch and Masterson are planning to rescue the site. I can think of no objection that neighbors could raise--there is ample parking, the building itself is a sad gap in the streetscape and in desperate need of renovation. On the other hand, the tenants of surrounding office buildings as well as the neighborhood in general could support the addition of a small cafe. Please grant their request for a change to "RMU".

Janet Ball 274 H St. Salt Lake City, UT 84103

Dear Mr. Jenkin,

I am writing on behalf of my wife and myself, in fact, for our entire family to register our complete and unqualified support of the plans put forth by Steve Hatch and Katie Masterson; we urge the GACC to follow suit. We have been residents of the Avenues for nearly 21 years. While Bill Spencer was still with us, we visited his store almost daily. Bill's store was a great place to see our neighbors and meet new friends; it was the sort of business that gave our neighborhood a real sense of community. We are convinced, having known Steve and Katie since they first opened their business, that they would continue the wonderful tradition of the late, great Bill Spencer.

Unfortunately, my wife and I will be working tomorrow night or we would attend the GACC meeting in person. In lieu of a live personal testimony, we felt it necessary to register our support for Hatch Chocolates via email. Please feel free to share this with any who might be interested.

Respectfully,

Llew, Sally, Bowen and Drake Humphreys

Llewellyn Humphreys 801.355.8859 <u>llewhumphreys@me.com</u> 380 E Street Salt Lake City, UT 84103

Attachment G
Department Comments

MEMORANDUM

DATE: JULY 9, 2010

TO: Ray Milliner, Planning Division

FROM: Alan R. Michelsen, Building Services Division

SUBJECT: Petition #PLNPCM2010-00369—PLNPCM2010-00370, Master plan, zoning map and

zoning text amendments for Hatch Family Chocolates located at 376 East 8th Avenue.

The Building Services Division has attempted a zoning review of the proposal from Hatch Family Chocolates to; (1) amend the Avenues Master Plan changing the designated future land use of the property located at 376 East 8th Avenue from one and two-family residential to residential mixed use and, (2) to amend the zoning map to rezone the above mentioned property from SR-1A to RMU-35 and, (3) to amend the zoning text in the RMU-35 zone to allow restaurants with no drive-through services in the RMU-35 zone.

- 1) Unable to provide a complete zoning review or determine landscaping requirements because plans are confusing and do not clearly identify what is existing and what is proposed and because existing and proposed parking calculations have not been provided to determine the percentage of intensification of use.
- 2) A 10 feet buffer setback is required for any new development including sidewalks on portions of the site directly abutting SR-1A zoning.
- 3) Property lines need to be dimensioned to verify compliance with the current legal description.
- Plans provide have been reduced so they no longer scale at the indicated 1'' = 10'
- 5) For a complete zoning review please refer to DRT notes dated June 21, 2010 and provide a more comprehensive site plan that clearly addresses the intensification of use issues raised in the DRT meeting.

Alan R. Michelsen Development Review Planner **Building Services Division** (801) 535-7142

Alan.michelsen@slcgov.com

We have reviewed the proposal listed under numbers PLNPCM2010-00369 and PLNPCM2010-00370 regarding the rezone of the property, an amendment of the Avenues Master Plan and a text amendment to allow restaurants with no drive through service. We have no objection to the proposal, however there are a number of issue that should be addressed prior to occupancy.

The site is currently served with 5 water connections: a 1-inch lawn meter, a 4-inch fire suppression line, a 3/4" culinary water meter, and two laterals not currently metered. The two laterals that are not currently metered need to be properly killed at the water main to avoid health concerns with stagnant water in the lateral. The 1-inch lawn meter and the 4-inch fire meter may remain. The 3/4" culinary meter appears to be undersized in being able to serve the mixed use development. Public Utilities requires that the building be served with one meter and that it be adequate to serve all portions of the mixed use development. If the owner wishes to sub-meter the water between the commercial and residential portions, it may be done so as a private matter.

Likewise, the project is currently serviced with a single 4-inch sanitary sewer line. If appropriate, the lateral may need to be upsized with the water lateral to a size appropriate to the development. An utility plan detailing the changes would need to be prepared by a licensed civil engineer and provided to us for any revisions to the site utilities.

Please feel free to contact me if you have any questions or concerns.

Thanks, Justin

Justin D. Stoker, PE, LEED® AP, CFM Salt Lake City Public Utilities
1530 S. West Temple, SLC, UT 84115
ph. (801) 483-6786 - justin.stoker@slcgov.com



Please consider the environment before printing this e-mail

July 7, 2010

Ray Milliner, Planning

Re: Zoning Map Amendment, Master Plan Amendment and Zoning Text Amendment – PLNPCM2010-00369 & PLNPCM2010-00370 at 376 East 8th Avenue.

The division of transportation review comments and recommendations are as follows:

We see no traffic impact for the proposed use in relation to the existing family market subject to the new development providing the required parking and maneuvering on site as needed. The existing site has parking that exceeded the required parking and therefore may accommodate minor expansion. The new proposal needs to provide parking calculation's to match the proposed development plan. The plan submitted shows 31 stalls but notes 41 stalls, which may limit the proposed plan.

Sincerely,

Barry Walsh

Cc Kevin Young, P.E.
Randy Drummond, P.E.
Peggy Garcia, Public Utilities
Ted Itchon, Fire
Larry Butcher, Permits
File

8:42:33 PM

Public Hearing:

<u>Hatch Family Chocolates Development Project</u> – A request by Steve Hatch for various approvals which would allow for the relocation of Hatch Family Chocolates to the former 8th Avenue Market. The property is located at approximately 376 8th Avenue.

<u>PLNPCM2010-00369 Master Plan Amendment</u> – A request to amend the Future Land Use Map of the Avenues Master Plan. The amendment would change the future land use classification of the property from Low-Density Residential to Mixed Use.

a. PLNPCM2010-00370 Zoning Map Amendment and Zoning Ordinance Text Amendment – A request to rezone property from SR-1A Special Development Pattern Residential to RMU-35 Residential Mixed Use in order to expand and operate an existing nonconforming commercial use on the property. The text amendment would modify Chapter 21A.24.190 Table of Permitted and Conditional Uses for Residential Zones to make a restaurant without drive through facilities a permitted use in the RMU-35 zoning district.

Chairperson De Lay recognized Ray Milliner as staff representative.

Mr. Milliner stated that the application is a request for three items: 1. A modification to the Avenues Zoning Map to change the zone of 376 8th to RMU-35. 2. Modify the future land use map in the Avenues Master Plan from SR-1A to MU and 3. To modify 21A.24.190 the table of permitted and conditional uses "to allow restaurants without a drive through service in the residential mixed use 35 (RMU-35) zones."

The purpose of these modifications is to allow the applicant, Hatch Family Chocolates, who have purchased the property, formally the 8th Avenue Market, a vacant commercial space, zoned SR-1-35 and they would like to move their business from their current location at the corner of E Street and 4th Avenue to that location. In order to do that, the sections need to be modified.

Mr. Milliner stated that staff had reviewed the application for compliance with the various requirements in the zoning ordinance and have found that it meets on all accounts.

The application was reviewed by the Avenues Community Council who forwarded a very positive recommendation. Mr. Milliner added that there are many emails and letters of support for this project from the community that to the point that he had never seen so much positive feedback.

Mr. Milliner stated that staff recommends that the Planning Commission review this application, conduct a public hearing and forward a positive recommendation on to the City Council on all three requests.

8:45:48 PM

Comments from the Applicant:

Mr. Hatch stated that they have been part of the Avenues for years and discussed what the 8th Avenue Market had been to the area in the past such as supplying a location for the community to be, and added that it was their hope to do the same.

He stated that in prior years, the same address held a restaurant, "The Cockatoo" and a residence. They are asking to renew that.

Comments from the public: None

Comments from the Commissioners: None

8:48:08 PM

Close of Public Hearing

Question from the Commissioners:

Commissioner Dean asked Mr. Milliner about the modification in the table of uses for RMU-35, to allow restaurants. She asked if the Commission should make the modifications for RMU-45?

Mr. Milliner stated that it is a current project to change the use tables.

8:50:47 PM

Motion: Commissioner Fife made the motion that regarding petition number PLNPCM2010-00369 and PLNPCM2010-00370 recommends that based on the staff report and the information received in the hearing today, the Commission forwards a favorable recommendation to the City Council pursuant to the analysis and findings.

Commissioner Gallegos seconded the Motion

Vote: Vote: Commissioners Luke, Gallegos, Fife, Dean, Wirthlin, Hill, Algarin and Woodhead all voted "Aye" the vote was unanimous. The motion passed.

Milliner, Ray

From: Sent: Jim jenkin [jim.jenkin@hsc.utah.edu] Tuesday, July 20, 2010 4:45 PM

To:

Milliner, Ray

Cc:

Greater Avenues CC Chair

Subject:

GACC action regarding PLNPCM2010-00369.

Salt Lake Planning Commission

Ms. Babs Delay, Chair

c/o Ray Milliner, Principal Planner

by email

Re: PLNPCM2010-00369.

20 July, 2010

Madame Chairman and Members of the Commission,

It is my pleasure to inform you that the Greater Avenues Community Council has reviewed the proposal by Mr. Steve Hatch, et al., for development and rezoning of the former 8th Avenue Meat and Grocery (376 East 8th Avenue), and the required surgical amendment of the Avenues Master Plan. Mr. Hatch and his architectural team presented to the GACC at its regular July meeting. Many community members spoke in favor of the applicant's project, and his good standing within the community. There were no substantive objections to the project as presented. Questions were asked and answered concerning adequacy of parking, construction impact and staging, and the noise of the air conditioning. It was noted that adjoining neighbors were not present and would be noticed by routine City procedure.

After all questions and comments a motion was passed without dissent to forward a favorable recommendation to the Planning Commission on the project and zoning change as presented. We would hope that the project would be presented again if substantial changes are made to what was presented.

Thank you for your consideration.

Respectfully submitted,

Jim Jenkin

Chair

Greater Avenues Community Council gaccchair@slc-avenues.org

7. Public Comment received at or after the Planning Commission public hearing JOLYN JONSSON
361-74 avenue SLC
84103

Ser, The Hatch
property parking lot
property parking lot
aluts my diversory and
nearby garage.

I am thielled at the
propert of the new
Hatch business,

Julyn Jonason

25 Hatch Prypoal

Milliner, Ray

From:

Marie Bambo & Choco (Woof) [mariebambo@hotmail.com]

Sent:

Monday, August 09, 2010 7:54 PM

To:

Milliner, Ray

Subject:

Hatch Family Chocolates.

Attachments:

Choco_Posing_HUN1_2008.JPG; stampa_girl_line_en.gif

Dear Mr. Milliner,

The Hatch's Chocolate shop is now a mainstay in the Avenues. It represents all that is right about our little community.

All of their ideas and plans have so far been very beneficial to the Avenues community; and helping make the Avenues more of a community.

Please grant them the approval of the mixed use permit! Small business could use a little support from the government.

Most sincerely, Marie & Gregg Bambo 893 13th Ave. SLC,UT 84103 (801)596-8631



Marie Bambo & Choco (Woof!)

FREE Animations for your email - by IncrediMail!

Click Here!

Remarks:	Petition No: PLNPCM2010-00370
Also see PLNPCM2010-00369 – Zoning Amendment	By: Stephen Hatch
	Master Plan Amendment
	Date Filed: June 8, 2010
	Address: 376 E Eighth Avenue



Master Plan Amendment



Address of Subject Property: 376 East 8th Avenue Project Name: 8th Avenue Properties, L.L.C. Name of Applicant: Stephen Hatch Phone: 801.532.4912 Address of Applicant: 390 East 4th Avenue E-mail Address of Applicant: stephenhatch@hotmail.com Cell/Fax: 801.641.6228 Applicant's Interest in Subject Property: purchasing property for Hatch Family Chocolates production Name of Property Owner: 8th Avenue limited L.L.C. Phone: 949.701.1972 E-mail Address of Property Owner; rhunt@rhbrokerage.com Cell/Fax: 949.606.0367

Please include with the application:

- 1. A statement declaring the purpose for the amendment and the exact language. Include proposed boundaries, master plan area, and / or zoning district changes.
- 2. Declare why the present master plan requires amending.
- A copy of the Sidwell Map(s) that cover for the subject area and list of affected properties Sidwell Numbers.
- 4. Depending on the request, the names and addresses of all property owners within 450 feet of the subject property. The address and Sidwell number of each property owner must be typed or clearly printed on gummed mailing label, Please include yourself and the appropriate Community Council Chair(s). Address labels are available at the address listed below. The cost of first class postage for each address is due at time of application. Please do not provide postage stamps.
- 5. If applicable, a signed, notarized statement of consent from property owner authorizing applicant to act as agent,
- 6. Filing fee of \$830.55, plus \$110.74 for each acre over one acre and the cost of first class postage is due at time of application.

Applications must be reviewed prior to submission. Please call 535-7700 for an appointment to review your application.

Notice: Additional information may be required by the project planner to ensure adequate information is provided for staff

All information submitted as part of the application may be copied and made public including profile nobal architectural or engineering drawings which will be made available to decision makers, public and any interested party

County tax parcel ("Sidwell") maps and names of property owners are available at:

> Salt Lake County Recorder 2001 South State Street, Room N1600 Salt Lake City, UT 84190-1051 Telephone: (801) 468-3391

File the complete application at:

Salt Dake City Buzz Center 451 South State Street, Room 215, Salt Lake City UT 841/1

Signature of Property Owner Or authorized agent

Mar 2008

member

Please Answer the Following Questions (Use an Additional Sheet if Necessary):

- 1. General Description of the proposed Master Plan Amendment:
- 2. A statement declaring the purpose for the amendment and the exact language. Include proposed boundaries, master plan area, and / or zoning district changes.
- 3. Declare why the present master plan requires amending.

Remarks: Petition No: PLNPCM2010-00369 Also see PLNPCM2010-00370 - Master By: Stephen Hatch Plan Amendment Zoning Amendment Date Filed: June 8, 2010 Address: 376 E Eighth Avenue





Zoning Amendment

☐ Amend the text of the Zoning Ordinance by amending Section:

OFFICE USE ONLY Petition No. Pungom 2010 0031 Date Received: 6 Reviewed By:

☐ Amend the Zoning Map by reclassifying the above property from a zone to a zone. (attach map or legal description)

Address of Subject Property: 376 East 8th Avenue	
Name of Applicant: Stephen Hatch	Phone: 801.532.4912
Address of Applicant: 390 East 4th Avenue	
E-mail Address of Applicant: stephenhatch@hotmail.com	Cell/Fax: 801.641.6228
Applicant's Interest in Subject Property: purchasing property	for Hatch Family Chocolates production
Name of Property Owner: 8th Avenue limited L.L.C.	Phone: 949.701.1972
E-mail Address of Property Owner: rhunt@rhbrokerage.com	Cell/Fax: 949.606.0367
County Tax ("Sidwell #"): 09-31-259-006-0000	Zoning: SR-1a
Legal Description (if different than tax parcel number):	i
	Existing Property Use SR-1a Proposed Property Use RMU-35

Please include with the application:

- 1. A statement of the text amendment or map amendment describing the purpose for the amendment and the exact language, boundaries and zoning district.
- A complete description of the proposed use of the property where appropriate.
- Reasons why the present zoning may not be appropriate for the area.
- Printed address labels for all property owners within 450 feet of the subject property. The address and Sidwell number of each property owner must be typed or clearly printed on gummed mailing label. Please include yourself and the appropriate Community Council Chair(s). Address labels are available at the address listed below. The cost of first class postage for each address is due at time of application. Please do not provide postage stamps.
- 5. Legal description of the property.
- Six (6) copies of site plans drawn to scale and one (1) 11 x 17 inch reduced copy of each plan and elevation drawing.
- .If applicable, a signed, notarized statement of consent from property owner authorizing applicant to act as agent
- Filing fee of \$885.92, plus \$110.74 for each acre over one acre and the cost of first classifications are strong from the cost of first classifications. of application.

Applications must be reviewed prior to submission. Please call 535-7700 for an appointment to review

Notice: Additional information may be required by the project planner to ensure adequate information is provided for staff analysis.

All information submitted as part of the application may be copied and made public including professional architectural or engineering drawings which will be made available to decision makers, public and any interested party.

County tax parcel ("Sidwell") maps and names of property owners are available at:

Salt Lake County Recorder 2001 South State Street, Room N1600 Salt Lake City, UT 84190-1051 Telephone: (801) 468-3391

File the complete application at:

Salt Lake City Buzz Center 451 South State Street, Room 215, Salt Lake City, UT 84111

Signature of Property Owner

Or authorized agent



DATE:

June 8, 2010

FROM:

Pollard Architects

TO:

Salt Lake City Planning and Zoning

Attention:

Ray Milliner

Principal Planner

PHONE:

801.535.7645

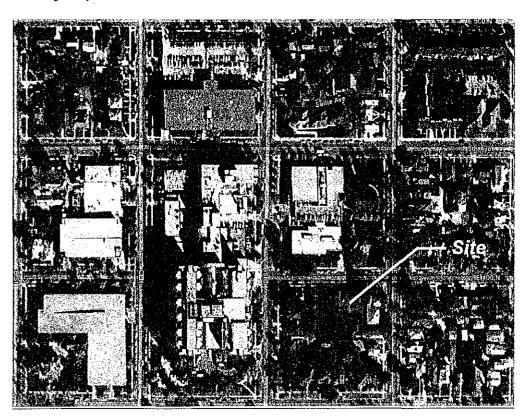
FAX:

801.535.6174

RE:

Zoning Amendment & Master Plan Amendment 8th Ave. Market-Hatch Family Chocolates

Vicinity Map



<u>Amendment</u>

This is a request by the authorized agent for a zoning ordinance text amendment and master plan amendment to rezone parcel number [09-31-259-006-0000] which is adjacent to the existing LDS Hospital. The existing structure was built in 1964 and exists as a non-conforming use for the current zoning of SR-1a. This is one of the few non-conforming uses in the avenues which has its own parking lot.

We are requesting a rezone to RMU-35 to accommodate an expansion of the current 8th Ave market to accommodate Hatch Family Chocolate's Sales, Manufacturing, and Office. The Parcel has historically been used for low scale commercial purposes. We are hoping with a rezone that the existing non-conforming use would then be solidified.

Description of the proposed use

Current zoning may not be appropriate for the area being it is already a nonconforming use. Hatch Family

Chocolates is planning on moving into the building and needs an expansion to accommodate their growth.

Current non conforming statues does not allow for such an expansion. Creating a zone which would better suite what the site is, as well as in the future. This site is within the proximity of the LDS Hospital and office building, which is zoned as urban Institutional and Institutional, A RMU-35 would be a good buffer between the Hospital and existing residential.

Legal Description of the Property:

The land referred to in this document is situated in Salt Lake County, State of Utah.

Beginning 99 feet East from the Northwest corner of Lot 3, Block 103, Plat D, Salt Lake City Survey; thence East 173 feet; thence South 175.5 feet; thence West 37 feet; thence South 49.5 feet; thence West 136 feet; thence North 165 feet to the point of beginning.

The Salt Lake County Assessor shows the address of said property to be:

376 EAST 8TH AVENUE SALT LAKE CITY, UT 84103

